Chain Valley Colliery

Quarterly attended noise monitoring Quarter 2 - 2021

Prepared for Great Southern Energy Pty Ltd (trading as Delta Coal) July 2021





Servicing projects throughout Australia and internationally

SYDNEY

Ground floor, 20 Chandos Street St Leonards NSW 2065 T 02 9493 9500 F 02 9493 9599

NEWCASTLE

Level 1, 146 Hunter Stree Newcastle NSW 2300 T 02 4907 4800 F 02 4907 4899

BRISBANE

Level 4, Suite 01, 87 Wickham Terrace Spring Hill QLD 4000 T 07 3839 1800 F 07 3839 1866

ADELAIDE

Level 1, 70 Pirie Street Adelaide SA 5000 T 08 8232 2253

PERTH PO Box 8155 Fremantle WA 6160

CANBERRA PO Box 9148 Deakin ACT 2600

www.emmconsulting.com.au



Chain Valley Colliery

Quarterly attended noise monitoring - Quarter 2 2021

Prepared for Great Southern Energy Pty Ltd (trading as Delta Coal) July 2021

EMM Newcastle Level 3, 175 Scott Street Newcastle NSW 2300

T 02 4907 4800E info@emmconsulting.com.au

www.emmconsulting.com.au

Chain Valley Colliery

Quarterly attended noise monitoring - Quarter 2 2021

Report Number

H210018 RP7

Client

Great Southern Energy Pty Ltd (trading as Delta Coal)

Date

16 July 2021

Version

v1 Final

Prepared by

Approved by

Lucas Adamson Senior Acoustic Consultant 16 July 2021

Katie Teyhan Associate 16 July 2021

This report has been prepared in accordance with the brief provided by the client and has relied upon the information collected at the time and under the conditions specified in the report. All findings, conclusions or recommendations contained in the report are based on the aforementioned circumstances. The report is for the use of the client and no responsibility will be taken for its use by other parties. The client may, at its discretion, use the report to inform regulators and the public.

© Reproduction of this report for educational or other non-commercial purposes is authorised without prior written permission from EMM provided the source is fully acknowledged. Reproduction of this report for resale or other commercial purposes is prohibited without EMM's prior written permission.

Table of Contents

1	Introduction										
2	Noise limits										
	2.1	Operational and sleep disturbance noise limits	2								
	2.2	Low frequency noise criteria	3								
3	Asses	ment methodology	5								
	3.1	Attended noise monitoring	5								
	3.2	Instrumentation	5								
	3.3	Determination of stability category	7								
4	Review	v of data and discussion	8								
5	Conclu	ision	13								
Refe	erences		14								

Appendices

Appendix A	Glossary of acoustic terms	A.1
Appendix B	Project approval extract	B.1
Appendix C	EPL extract	C.1
Appendix D	Calibration certificates	D.1

Tables

Table 2.1	Noise impact assessment criteria	2
Table 2.2	One-third octave low frequency noise threshold levels	3
Table 3.1	Attended noise monitoring locations	5
Table 3.2	Stability categories and temperature lapse rates	7
Table 4.1	Chain Valley Colliery attended noise monitoring results – Q2 2021	9
Table A.1	Glossary of acoustic terms	A.2
Table A.2	Perceived change in noise	A.3

Figures

Figure 3.1	Site boundary and noise monitoring locations	6
Figure A.1	Common noise levels	A.3

1 Introduction

EMM Consulting Pty Limited (EMM) was engaged to undertake operator-attended noise surveys on behalf of Great Southern Energy Pty Ltd (Delta Coal).

The purpose of the monitoring was to address requirements of the approved Chain Valley Colliery Noise Management Plan (NMP), prepared to satisfy the requirements of the Development Consent SSD-5465 (DC) and Environment Protection License (EPL) 1770. It is of note that Modification 3 (Mod 3) of the DC was approved by the NSW Department of Planning, Industry and Environment (DPIE) in June 2020, and Delta Coal is currently in the process of updating the NMP to reflect any changes to, or additional, operational noise conditions.

The NMP requires noise monitoring to occur on a quarterly basis. This report presents the results and findings of attended noise monitoring conducted during the second quarter (Q2) of 2021, on 15 and 16 June 2021.

The following material was referenced as part of this assessment:

- DPIE, Development Consent SSD-5465, as modified in June 2020 (current as of the monitoring date 15 June 2021);
- NSW Environment Protection Authority (EPA), Environment Protection License 1770, as varied on 2 April 2019 (current as of the monitoring date 15 June 2021);
- Chain Valley Colliery Noise Management Plan (currently approved NMP), approved by NSW Department of Planning and Environment on 12 March 2014;
- Chain Valley Colliery and Mannering Colliery Noise Management Plan (revised NMP DPIE approval pending), updated following Mannering Colliery Mod 5 approval.
- NSW EPA, Industrial Noise Policy (INP), 2000;
- NSW EPA, Industrial Noise Policy application notes, 2017; and
- NSW EPA, Noise Policy for Industry (NPfl), 2017.

A glossary of acoustic terms relevant to this report is provided in Appendix A.

2 Noise limits

2.1 Operational and sleep disturbance noise limits

Chain Valley Colliery noise limits are provided in Table 1, Condition 7 of Schedule 3 of the DC and Conditions L5.1 and L5.2 of the EPL. Extracts of the relevant sections of the DC and EPL pertaining to noise are provided in Appendix B and Appendix C, respectively. Assessment locations and relevant noise impact assessment criteria are summarised in Table 2.1.

Assessment location	Day L _{Aeq,15 minute} , dB	Evening L _{Aeq,15 minute} , dB	Night L _{Aeq,15 minute} , dB	Night L _{A1,1 minute} , dB
R8 (EPL Point 9)	38	38	38	45
R11 (EPL Point 12)	49	49	49	54
R12 (EPL Point 13)	49	49	49	53
R13 (EPL Point 14)	43	43	43	49
R15 (EPL Point 16)	36	36	36	45
R19 (EPL Point 20)	37	37	37	45
R22 (EPL Point 23)	46	46	46	46
ll other privately-owned land	35	35	35	45

Table 2.1 Noise impact assessment criteria

It is of note that the noise limits outlined in the DC and EPL are inconsistent, with the EPL appearing to contain a typographical error for the noise limits applicable at EPL Point 23 (R22).

The DC outlines noise limits of $L_{Aeq,15 \text{ minute}}$ 46 dB for the day, evening and night periods, along with an $L_{A1,1 \text{ minute}}$ noise limit of 46 dB. However, the EPL outlines noise limits of $L_{Aeq,15 \text{ minute}}$ 46 dB for the day and evening periods, and night period noise limits of $L_{Aeq,15 \text{ minute}}$ 36 dB and $L_{A1,1 \text{ minute}}$ of 45 dB.

For the purpose of this assessment, it has been assumed that the R22 (EPL Point 23) noise limits outlined in the EPL are a typographical error and as such, the noise limits specified in the DC have been used for assessing compliance at R22.

The DC specifies the following meteorological conditions under which noise limits do not apply:

- during periods of rain or hail;
- average wind speed at microphone height exceeds 5 m/s;
- wind speeds greater than 3 m/s at 10 m above ground level; or
- temperature inversion conditions greater than 3°C/100 m.

The EPL specifies the following meteorological conditions under which noise limits do not apply:

- wind speeds greater than 3 m/s at 10 m above ground level;
- stability category F temperature inversion conditions and wind speeds greater than 2 m/s at 10 m above ground level; or
- stability category G temperature inversion conditions.

If noise limits are satisfied adopting the EPL meteorological conditions exclusion rules, then the DC noise limits will also be met.

For this assessment, the recorded L_{Amax} has been used as a conservative estimate of the $L_{A1,1 \text{ minute}}$. The INP application notes (EPA 2013) state that the EPA accepts sleep disturbance analysis based on either the $L_{A1,1 \text{ minute}}$ or L_{Amax} metrics, with the L_{Amax} resulting in a more conservative assessment of site noise emissions.

The DC and EPL state that modifying factor corrections shall be applied to the measured site noise levels before comparison to the relevant noise limits, where applicable, in accordance with Section 4 of the INP. The INP application notes state that Section 4 of the INP has been withdrawn and that Fact Sheet C of the NPfI (EPA 2017) now applies for the application of modifying factors.

2.2 Low frequency noise criteria

Condition 5 in Appendix 8 of the DC and L5.9 of the EPL state that noise generated by Chain Valley Colliery is to be measured in accordance with the relevant requirements of the INP. The INP application notes state that modifying factor adjustments outlined in Fact Sheet C of the NPfI are to be used when assessing certain characteristics of a noise source such as low frequency noise.

Fact sheet C of the NPfI provides guidelines for applying modifying factor adjustments to account for low frequency noise emissions. The NPfI specifies that a difference of 15 dB or more between site 'C-weighted' and site 'A-weighted' noise emission levels identifies the potential for an unbalanced noise spectrum and potential increased annoyance at a residential receiver.

Where a difference of 15 dB or more between site 'C-weighted' and site 'A-weighted' noise emission levels is identified, the one-third octave noise levels recorded should be compared to the low frequency noise threshold values in Table C2 of the NPfI (EPA 2017), which has been reproduced in Table 2.2.

Table 2.2 One-third octave low frequency noise threshold levels

	One-third octave Lzeq,15 minute threshold levels														
Frequency (Hz)	10	12.5	16	20	25	31.5	40	50	63	80	100	125	160		
dB (Z)	92	89	86	77	69	61	54	50	50	48	48	46	44		

The following modifying factor corrections for low frequency noise are to be applied to the site $L_{Aeq,15 minute}$ noise contribution where the site 'C-weighted' and site 'A-weighted' noise emission level is 15 dB or more and:

• where any of the one-third octave noise levels in Table 2.2 are exceeded by up to and including 5 dB and cannot be mitigated, a 2 dB positive adjustment to measured/predicted A-weighted levels applies for the evening/night period; or

• where any of the one-third octave noise levels in Table 2.2 are exceeded by more than 5 dB and cannot be mitigated, a 5 dB positive adjustment to measured/predicted A-weighted levels applies for the evening/night period and a 2 dB positive adjustment applies for the daytime period.

Hence, where possible throughout each survey the operator has estimated the difference between site 'C-weighted' and site 'A-weighted' noise emission levels by matching audible sounds with the response of the sound analyser ($L_{Ceq}-L_{Aeq}$). Where this was found to be 15 dB or greater, the measured one-third octave frequencies have been compared to the values in Table 2.2 to identify the relevant modifying factor adjustments (if applicable). This method for the application of modifying adjustments for low frequency noise has been applied to this assessment as presented in Section 4.

It is of note that the NPfI states that low frequency noise modifying factor adjustments only apply under the standard or noise-enhancing meteorological conditions as per Fact Sheet D of the NPfI.

3 Assessment methodology

3.1 Attended noise monitoring

To quantify noise emissions from Chain Valley Colliery, attended noise monitoring surveys were completed at representative locations, in accordance with the approved NMP.

Noise monitoring locations required as per the NMP, as well as two additional locations (R12 and R13) as per the EPL, and their coordinates are listed in Table 3.1 and are shown in Figure 3.1.

Table 3.1 Attended noise monitoring locations

Monitoring location	Assessment location	Description	Coordinate	Coordinates (MGA56)			
			Easting	Northing			
ATN001 ¹	R8 (EPL Point 9)	Griffith Street, Mannering Park	364140	6330594			
ATN002	R11 (EPL Point 12)	Lakeshore Avenue, Kingfisher Shores	365218	6329388			
ATN003	R15 (EPL Point 16)	Short Street, Macquarie Shores	365165	6328323			
ATN004	R14	Lloyd Avenue, Chain Valley Bay	365949	6328530			
ATN005	R17	Teragalin Drive, Chain Valley Bay	366560	6328590			
ATN006	R19 (EPL Point 20)	Sunset Parade, Chain Valley Bay	366305	6329321			
ATN007 ²	R22 (EPL Point 23)	Cams Boulevard, Chain Valley Bay	366425	6331135			
R12 ³	R12 (EPL Point 13)	Lakeshore Avenue, Kingfisher Shores	365185	6329352			
R13 ⁴	R13 (EPL Point 14)	Karoola Avenue, Kingfisher Shores	365391	6329169			

Notes: 1. Noise monitoring location ATN001 (for R9) is also representative of assessment location R8, however R8 has higher (less stringent) noise limits.

2. Due to access issues, noise monitoring for ATN007 was conducted at an intermediate location with site contributions calculated back to R22.

3. Noise monitoring at R12 is conducted as required by the EPL. This is completed in conjunction with ATN002 as this monitoring location is representative of both R11 and R12.

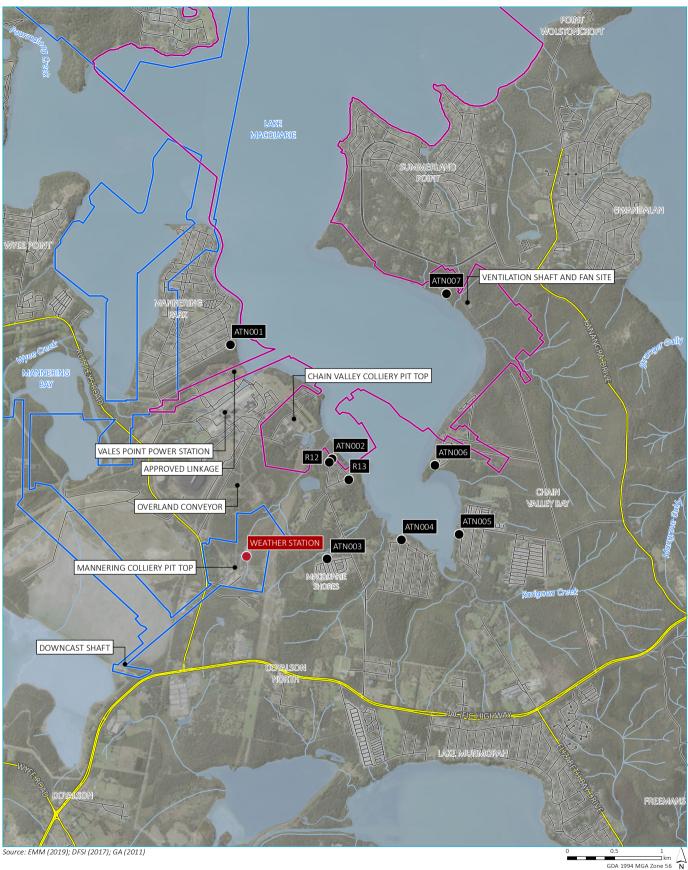
4. Noise monitoring at R13 is conducted as required by the EPL.

As per the NMP, attended noise monitoring is scheduled considering the occurrence of regular operations at Chain Valley Colliery. Noise monitoring avoids scheduled down-time or maintenance. Regular operations were occurring during this round of noise monitoring.

3.2 Instrumentation

Two Brüel & Kjær (B&K) 2250 Type 1 sound analysers (s/n 2759405 and 3029363) were used to conduct 15-minute attended measurements and record one-third octave frequency and statistical noise indices. The sound analysers were calibrated before and on completion of the survey using a Svantek Type SV 36 calibrator (s/n 79952). Instrumentation calibration certificates are provided in Appendix D.

Where possible throughout each survey, the operator has quantified the contribution of site noise and other significant noise sources. This was done by matching audible sounds with the response of the sound analyser (where applicable) and/or via post-analysis of data (eg low-pass filtering).



a

Chain Valley Colliery development consent boundaryMannering Colliery project approval boundary

Noise monitoring location

Weather station

- ----- Main road ----- Local road
- Watercourse/drainage line
 - Waterbody

Site boundary and noise monitoring locations

Chain Valley Colliery noise monitoring Figure 3.1



3.3 Determination of stability category

For the purpose of this assessment and as required by the DC, EPL and NMP, stability categories were determined for each 15-minute attended monitoring period. The stability category data for the monitoring period was obtained from Mannering Colliery's meteorological station located to the north of the site (refer Figure 3.1).

The stability categories and associated ranges in temperature lapse rates are presented in Table 3.2.

Table 3.2 Stability categories and temperature lapse rates

Stability category	Temperature lapse rate (ΔT) (°C/100 m)	
А	ΔT < -1.9	
В	-1.9 ≤ ΔT < -1.7	
C	-1.7 ≤ ΔT < -1.5	
D	-1.5 ≤ ΔT < -0.5	
E	-0.5 ≤ ΔT < 1.5	
F	$1.5 \le \Delta T < 4.0$	
G	$\Delta T \ge 4.0$	

Source: INP (EPA 2000).

4 Review of data and discussion

Chain Valley Colliery noise contribution was determined for each survey using in-field observations and postanalysis of data as required (eg removing higher frequencies that are not mine related). Attended noise monitoring was completed for 15 minutes at each monitoring location during the day, evening and night periods on 15 and 16 June 2021. Results of attended noise measurements are summarised in Table 4.1.

The meteorological data for the monitoring period was sourced from Mannering Colliery's meteorological station to determine applicability of noise limits in accordance with the DC and EPL. In accordance with the DC, noise limits were not applicable during 16 of the 27 measurements, due to the presence of atmospheric stability category F at the time of the measurements. In accordance with the EPL, noise limits were applicable during all of the 27 measurements.

Low frequency noise was conservatively assessed by comparison of the total measured one-third octave L_{Aeq} noise levels to the NPfI one-third octave low frequency noise thresholds for measurements when the site was audible. Measured noise levels exceeded the relevant LFN threshold levels during the evening and night-time measurements at ATN007. A 2 dB positive adjustment was found to be relevant and was applied to the estimated site $L_{Aeq,15 minute}$ noise contributions (as shown in Table 4.1).

Site noise was inaudible during 20 of the 27 measurements. Typically, when a particular source is not audible above local ambient noise levels, the likely L_{Aeq} noise contribution of that source is generally at least 10 dB below the measured background (L_{A90}) level. The measured total $L_{A90,15 \text{ minute}}$ noise level was at or below the relevant $L_{Aeq,15 \text{ minute}}$ limit for 14 of the 20 measurements (where site noise was inaudible). The measurements, for which the measured total $L_{A90,15 \text{ minute}}$ noise level was above the relevant noise limit, were noted to have been influenced by noise from the Vales Point Power Station, road traffic and/or natural sounds (eg insects, bird noise, wind in foliage etc.). Therefore, Chain Valley Colliery noise contributions were considered to be below (satisfied) the relevant noise limits during all 20 measurements where site noise was inaudible.

At the monitoring locations where site noise was audible, Chain Valley Colliery noise contributions were below (satisfied) the relevant noise limits.

					Total n	ioise lev	els, dB			Site cor	ntributio	ons, dB	Noise l	imits, dB	Meteorological		Comments
Location	Date	Start time	L _{Amin}	L _{A90}	L _{Aeq}	L _{A10}	L _{A1}	L _{Amax}	L _{Ceq}	LFN mod. factor ¹	L _{Aeq}	L _{Amax} ²	L _{Aeq}	L _{Amax} ²	conditions ³ limits apply (DC/EPL) (Y/N)	(DC/EPL)	
ATN001	15/6	16:59 (Day)	43	44	48	48	54	78	63	Nil	IA	N/A	38	N/A	0.3 m/s @ 176° B class stability Y/Y	Nil / Nil	CVC inaudible. VPPS hum, insects and frogs consistently audible. Bird noise frequently audible. Traffic passbys, resident noise and dogs barking occasionally audible.
ATN001	15/6	20:03 (Eve.)	40	41	51	44	62	75	63	Nil	IA	N/A	38	N/A	0.4 m/s @ 263° F class stability N/Y	'N/A' / Nil	CVC inaudible. VPPS hum, insects and frogs consistently audible. Traffic passbys, distant traffic, bird/bat noise and resident noise occasionally audible.
ATN001	16/6	01:00 (Night)	40	41	42	43	44	59	62	Nil	IA	IA	38	45	0.2 m/s @ 202° F class stability N/Y	'N/A' / Nil	CVC inaudible. VPPS hum, insects and frogs consistently audible. Distant traffic occasionally audible.
ATN002	15/6	14:04 (Day)	33	37	48	50	61	67	59	Nil	IA	N/A	49	N/A	1.2 m/s @ 172° A class stability Y/Y	Nil / Nil	CVC inaudible. VPPS hum, insects and birds consistently audible. Occasional noise from local traffic, dog barking and plane flying above.
ATN002	15/6	21:40 (Eve.)	40	41	42	43	44	55	65	Nil	≤32	N/A	49	N/A	0.1 m/s @ 99° F class stability N/Y	'N/A' / Nil	CVC alarm sound just audible. VPPS hum consistently audible. Occasional noise from birds and local traffic.
ATN002	16/6	02:05 (Night)	41	42	44	45	46	53	65	Nil	<44	48	49	54	0.3 m/s @ 186° F class stability N/Y	'N/A' / Nil	CVC forklift occasional audible. VPPS hum consistently audible. Occasional noise from birds and fruit bats.
ATN003	15/6	13:45 (Day)	29	33	45	45	56	69	56	Nil	IA	N/A	36	N/A	1.2 m/s @ 185° A class stability Y/Y	Nil / Nil	CVC inaudible. VPPS hum just audible on occasion. Insects and birds consistently audible. Occasional noise from local traffic, domestic activities, dog barking and planes flying above. Nearby resident talking for a brief moment.

Table 4.1 Chain Valley Colliery attended noise monitoring results – Q2 2021

					Total r	noise lev	els, dB			Site cor	ntributio	ons, dB	Noise	imits, dB	Meteorological		Comments
Location	Date	Start time	L _{Amin}	L _{A90}	L _{Aeq}	L _{A10}	L _{A1}	L _{Amax}	L _{Ceq}	LFN mod. factor ¹	L _{Aeq}	L _{Amax} ²	L _{Aeq}	L _{Amax} ²	conditions ³ limits apply (DC/EPL) (Y/N)	(DC/EPL)	
ATN003	15/6	21:00 (Eve.)	36	38	40	41	43	59	61	Nil	IA	N/A	36	N/A	0.4 m/s @ 286° F class stability N/Y	'N/A' / Nil	CVC inaudible. MC CHPP noise consistently audible. VPPS hum consistently audible. Birds occasionally audible. Occasional noise from distant traffic.
ATN003	16/6	01:45 (Night)	39	40	41	42	44	55	62	Nil	IA	IA	36	45	0.3 m/s @ 168° F class stability N/Y	'N/A' / Nil	CVC inaudible. MC CHPP and overland conveyor noise consistently audible. VPPS hum consistently audible. Birds and fruit bats frequently audible. Noise from plane flying above audible once.
ATN004	15/6	14:41 (Day)	28	33	51	51	63	73	60	Nil	IA	N/A	35	N/A	0.9 m/s @ 165° A class stability Y/Y	Nil / Nil	CVC inaudible. VPPS hum just audible on occasion. Birds consistently audible. Occasional noise from local traffic, dog barking and helicopter flying above.
ATN004	15/6	19:20 (Eve.)	31	35	42	42	54	62	57	Nil	IA	N/A	35	N/A	0.7 m/s @ 249° E class stability Y/Y	Nil / Nil	CVC inaudible. VPPS hum, distant traffic, insects and frogs consistently audible. Traffic passbys, bird/bat noise, resident noise and dogs barking occasionally audible.
ATN004	15/6	22:21 (Night)	32	34	37	38	42	66	55	Nil	IA	IA	35	45	0.5 m/s @ 319° F class stability N/Y	'N/A' / Nil	CVC inaudible. VPPS hum consistently audible. Birds frequently audible. Occasional noise from distant traffic.
ATN005	15/6	17:27 (Day)	33	36	42	43	50	62	56	Nil	IA	N/A	35	N/A	0.1 m/s @ 162° A class stability Y/Y	Nil / Nil	CVC inaudible. VPPS hum, distant traffic, insects and frogs consistently audible. Bird noise and distant dogs barking occasionally audible.
ATN005	15/6	18:23 (Eve.)	33	35	44	46	55	60	58	Nil	IA	N/A	35	N/A	0.4 m/s @ 231° F class stability N/Y	'N/A' / Nil	CVC inaudible. VPPS hum, distant traffic, insects and frogs consistently audible. Resident noise, local traffic and aircraft noise occasionally audible.

Table 4.1Chain Valley Colliery attended noise monitoring results – Q2 2021

					Total r	noise lev	els, dB			Site co	ntributic	ons, dB	Noise	limits, dB	Meteorological	Exceedance, dB	Comments
Location	Date	Start time	L _{Amin}	L _{A90}	L _{Aeq}	L _{A10}	L _{A1}	L _{Amax}	L _{Ceq}	LFN mod. factor ¹	L _{Aeq}	L _{Amax} ²	L _{Aeq}	L _{Amax} ²	conditions ³ (D limits apply (DC/EPL) (Y/N)	(DC/EPL)	
ATN005	16/6	01:49 (Night)	36	37	38	39	42	48	57	Nil	IA	IA	35	45	0.3 m/s @ 168° F class stability N/Y	'N/A' / Nil	CVC inaudible. VPPS hum, insects and frogs consistently audible. Distant traffic, bird/bat noise, aircraft noise and distant dogs barking occasionally audible.
ATN006	15/6	17:47 (Day)	32	34	39	41	46	56	56	Nil	IA	N/A	37	N/A	0.3 m/s @ 209° F class stability N/Y	'N/A' / Nil	CVC inaudible. VPPS hum, distant traffic, insects and frogs consistently audible.
ATN006	15/6	18:02 (Eve.)	30	33	37	40	48	53	56	Nil	IA	N/A	37	N/A	0.4 m/s @ 264° E class stability Y/Y	Nil / Nil	CVC inaudible. VPPS hum, distant traffic, insects and frogs consistently audible. Bird noise and aircraft noise occasionally audible.
ATN006	16/6	02:10 (Night)	33	34	36	37	39	57	57	Nil	IA	IA	37	45	0.4 m/s @ 228° F class stability N/Y	'N/A' / Nil	CVC inaudible. VPPS hum, insects and frogs consistently audible. Bird/bat noise and distant dogs barking occasionally audible.
ATN007 ⁴	15/6	15:12 (Day)	45	46	47	48	50	60	68	Nil	38	N/A	46 ⁵	N/A	0.9 m/s @ 110° A class stability Y/Y	Nil / Nil	CVC vent fan consistently audible. Birds consistently audible.
ATN007 ⁴	15/6	20:11 (Eve.)	45	46	47	47	48	62	68	2 dB	40 (38+2)	N/A	46 ⁵	N/A	0.5 m/s @ 321° F class stability N/Y	'N/A' / Nil	CVC vent fan consistently audible. Birds consistently audible. Distant traffic occasionally audible.
ATN007 ⁴	16/6	01:04 (Night)	46	47	47	48	49	62	69	2 dB	41 (39+2)	47	46 ⁵	46	0.2 m/s @ 202° F class stability N/Y	'N/A' / Nil	CVC vent fan consistently audible. Birds and fruit bats occasionally audible.
R12	15/6	14:04 (Day)	33	37	48	50	61	67	59	Nil	IA	N/A	49	N/A	1.2 m/s @ 172° A class stability Y/Y	Nil / Nil	CVC inaudible. VPPS hum, insects and birds consistently audible. Occasional noise from local traffic, dog barking and plane flying above.

Table 4.1 Chain Valley Colliery attended noise monitoring results – Q2 2021

					Total n	oise lev	els, dB			Site cor	ntributio	ons, dB	Noise li	imits, dB	Meteorological	Exceedance, dB	Comments
Location	Date	Start time	L _{Amin}	L _{A90}	L _{Aeq}	L _{A10}	Lai	L _{Amax}	L _{Ceq}	LFN mod. factor ¹	L _{Aeq}	L _{Amax} ²	L _{Aeq}	L _{Amax} ²	conditions ³ limits apply (DC/EPL) (Y/N)	(DC/EPL)	
R12	15/6	21:40 (Eve.)	40	41	42	43	44	55	65	Nil	≤32	N/A	49	N/A	0.1 m/s @ 99° F class stability N/Y	'N/A' / Nil	CVC alarm sound just audible. VPPS hum consistently audible. Occasional noise from birds and local traffic.
R12	16/6	02:05 (Night)	41	42	44	45	46	53	65	Nil	<44	48	49	53	0.3 m/s @ 186° F class stability N/Y	'N/A' / Nil	CVC forklift occasional audible. VPPS hum consistently audible. Occasional noise from birds and fruit bats.
R13	15/6	14:21 (Day)	30	34	48	50	61	67	57	Nil	IA	N/A	43	N/A	1.7 m/s @ 172° A class stability Y/Y	Nil / Nil	CVC inaudible. VPPS hum, insects and birds consistently audible. Occasional noise from local traffic, dog barking, plane flying above and resident working nearby.
R13	15/6	19:00 (Eve.)	34	36	38	39	44	52	55	Nil	IA	N/A	43	N/A	0.7 m/s @ 255° E class stability Y/Y	Nil / Nil	CVC inaudible. VPPS hum, distant traffic, insects and frogs consistently audible. Bird/bat noise occasionally audible.
R13	16/6	01:25 (Night)	42	43	44	45	45	57	58	Nil	IA	IA	43	49	0.3 m/s @ 137° F class stability N/Y	'N/A' / Nil	CVC inaudible. VPPS hum, distant traffic, insects and frogs consistently audible. Bird/bat noise occasionally audible.

Table 4.1Chain Valley Colliery attended noise monitoring results – Q2 2021

Notes: 1. Modifying factor adjustment for low frequency noise in accordance with Fact sheet C of the NPfl (refer to Section 2.2).

2. For assessment purposes the L_{Amax} and the $L_{A1,1 minute}$ are interchangeable.

3. Meteorological data were taken as an average over 15 minutes from Mannering Colliery's weather station (Refer to Section 5.1).

4. Due to access issues, noise monitoring for ATN007 was conducted at an intermediate location. Total noise levels shown were measured at the alternative location and site contributions were calculated back to ATN007 (R22/EPL Point 23).

5. For the purposes of this assessment, the noise limits specified in the DC have been used for assessing compliance at monitoring location ATN007 (R22/EPL Point 23).

6. Modifying factor adjustments for low frequency noise only apply under the standard and/or noise-enhancing meteorological conditions in accordance with Fact Sheet C of the NPfl (refer to Section 2.2).

7. IA = inaudible, N/A = not applicable.

5 Conclusion

EMM has completed a review of mine noise from Chain Valley Colliery within the surrounding community based on attended measurements conducted on 15 and 16 June 2021.

The meteorological data for the monitoring period was sourced from Mannering Colliery's meteorological station to determine applicability of noise limits in accordance with the DC and EPL. In accordance with the DC, noise limits were not applicable during 16 of the 27 measurements, due to the presence of atmospheric stability category F at the time of the measurements. In accordance with the EPL, noise limits were applicable during all of the 27 measurements.

The assessment of noise contributions from site included consideration of modifying factors for noise characteristics where relevant and in accordance with the NPfI. A modifying factor adjustment for low frequency noise was applicable during the evening and night-time measurements at ATN007. Therefore, in accordance with the NPfI, a 2 dB positive adjustment was applied to the estimated site L_{Aeq,15 minute} noise contribution for the evening and night-time measurements at ATN007 before comparison to the relevant noise limit.

Chain Valley Colliery noise contributions for this round (Q2) of noise monitoring were below (satisfied) the relevant noise limits at all monitoring locations as outlined in the DC and NMP, where applicable.

References

Chain Valley Colliery Noise Management Plan, 2014. NSW Department of Planning and Environment, Development Consent SSD5465, 2020. NSW Environment Protection Authority, Environment Protection License 1770, 2019. NSW Environment Protection Authority, Industrial Noise Policy, 2000. NSW Environment Protection Authority, Industrial Noise Policy Application notes, 2017. NSW Environment Protection Authority, Noise Policy for Industry, 2017. Appendix A

Glossary of acoustic terms

Several technical terms are discussed in this report. These are explained in Table A.1.

Table A.1Glossary of acoustic terms

Term	Description
dB	Noise is measured in units called decibels (dB). There are several scales for describing noise, the most common being the 'A-weighted' scale. This attempts to closely approximate the frequency response of the human ear.
L _{A1}	The 'A-weighted' noise level which is exceeded 1% of the time.
LA1,1 minute	The 'A-weighted' noise level exceeded for 1% of the specified time period of 1 minute.
L _{A10}	The 'A-weighted' noise level which is exceeded 10% of the time. It is approximately equivalent to the average of maximum noise level.
L _{A90}	Commonly referred to as the background noise level. The 'A-weighted' noise level exceeded 90% of the time.
L _{Aeq}	The energy average noise from a source. This is the equivalent continuous 'A-weighted' sound pressure level over a given period. The L _{Aeq,15 minute} descriptor refers to an L _{Aeq} noise level measured over a 15-minute period.
L _{Amin}	The minimum 'A-weighted' noise level received during a measuring interval.
L _{Amax}	The maximum root mean squared 'A-weighted' sound pressure level (or maximum noise level) received during a measuring interval.
L _{Ceq}	The equivalent continuous 'C-weighted' sound pressure level over a given period. The L _{Ceq,15 minute} descriptor refers to an L _{Ceq} noise level measured over a 15 minute period. C-weighting can be used to measure low frequency noise.
Day period	Monday – Saturday: 7 am to 6 pm, on Sundays and Public Holidays: 8 am to 6 pm.
Evening period	Monday – Saturday: 6 pm to 10 pm, on Sundays and Public Holidays: 6 pm to 10 pm.
Night period	Monday – Saturday: 10 pm to 7 am, on Sundays and Public Holidays: 10 pm to 8 am.
Temperature inversion	A meteorological condition where the atmospheric temperature increases with altitude.

It is useful to have an appreciation of decibels (dB), the unit of noise measurement. Table A.2 gives an indication as to what an average person perceives about changes in noise levels. Examples of common noise levels are provided in Figure A.1.

Table A.2Perceived change in noise

Change in sound pressure level (dB)	Perceived change in noise in surrounding environment
up to 2	not perceptible
3	just perceptible
5	noticeable difference
10	twice (or half) as loud
15	large change
20	four times (or quarter) as loud




Figure A.1 Common noise levels

Appendix B

Project approval extract

must commission a suitably qualified person, whose appointment has been approved by the Planning Secretary at least one month prior to undertaking the audit, to conduct an Independent Traffic Audit of the development. This audit must:

- (a) be undertaken without prior notice to the Applicant, and in consultation with TfNSW, NCC, CC Council and the CCC;
- (b) assess the impact of the development on the performance and safety of the road network, including a review of:
 - haulage records;
 - accident records on the haulage route, infringements relating to the code of conduct and any incidents involving haulage vehicles;
 - community complaints register; and
- (c) assess the effectiveness of the Road Transport Protocol; and, if necessary, recommend measures to reduce or mitigate any adverse (or potentially adverse) impacts.
- 5. Within 1 month of receiving the audit report, or as otherwise agreed by the Planning Secretary, the Applicant must submit a copy of the report to the Planning Secretary, with a detailed response to any of the recommendations contained in the audit report, including a timetable for the implementation of any measures proposed to address the recommendations in the audit report.

A summary of the audit report must be included in the Annual Review.

Alternative Coal Transport Options

- 6. Prior to 31 December 2014, and every three years thereafter, the Applicant must prepare and submit to the Planning Secretary for approval, a study of the reasonable and feasible options to reduce or eliminate the use of public roads to transport coal from the development, unless otherwise agreed by the Planning Secretary. The assessment must include:
 - (a) an analysis of the capital, construction and operating costs of the alternative transport options; and
 - (b) quantified social and environmental impacts associated with road and rail transport.

NOISE

Noise Impact Assessment Criteria

7. The Applicant must ensure that the noise generated by the development at any residence on privatelyowned land does not exceed the criteria for the location in Table 1 nearest to that residence.

Location	Day	Evening	Nigi	ht
Location	LAeq(15 min)	LAeq(15 min)	LAeq(15 min)	LA1(1 min)
R8	38	38	38	45
R11	49	49	49	54
R12	49	49	49	53
R13	43	43	43	49
R15	36	36	36	45
R19	37	37	37	45
R22	46	46	46	46
all other privately-owned land	35	35	35	45

Table 1: Noise Criteria dB(A)

Notes:

- To interpret the locations referred to in Table 1, see Appendix 6 and the EIS; and
- Noise generated by the development is to be measured in accordance with the relevant requirements, and exemptions (including certain meteorological conditions), of the NSW Industrial Noise Policy. Appendix 8 sets out the meteorological conditions under which these criteria apply, and the requirements for evaluating compliance with these criteria.

However, these criteria do not apply if the Applicant has a written agreement with the relevant landowner to exceed the noise criteria, and the Applicant has advised the Department in writing of the terms of this agreement.

Operating Conditions

8. The Applicant must:

- (a) implement best management practice, including all reasonable and feasible noise mitigation measures, to minimise the construction, operational and transport noise generated by the development;
- (b) regularly assess the noise monitoring and meteorological data and relocate, modify, and/or stop operations on site to ensure compliance with the relevant conditions of this consent;
- (c) minimise the noise impacts of the development during meteorological conditions under which the noise limits in this consent do not apply (see Appendix 8);
- (d) use its best endeavours to achieve the long-term noise goals in Table 2, where reasonable and feasible, and report on progress towards achieving these goals in each Annual Review;
- (e) carry out a comprehensive noise audit of the development in conjunction with each independent environmental audit; and
- (f) prepare an action plan to implement any additional reasonable and feasible onsite noise mitigation measures identified by each audit;

to the satisfaction of the Planning Secretary.

Table 2: Long-term Noise Goals dB(A)

Location	Day	Evening	Night
Location	LAeq(15 min)	LAeq(15 min)	LAeq(15 min)
R11 – R13	41	41	41
R22	40	40	40

Notes:

- To interpret the locations referred to in Table 2, see Appendix 6 and the EIS; and
- Noise generated by the development is to be measured in accordance with the relevant requirements, and exemptions (including certain meteorological conditions), of the NSW Industrial Noise Policy. Appendix 8 sets out the meteorological conditions under which these criteria apply, and the requirements for evaluating compliance with these criteria.

Noise Management Plan

- 9. The Applicant must prepare a Noise Management Plan for the development to the satisfaction of the Planning Secretary. This plan must:
 - (a) be prepared in consultation with the EPA and submitted to the Planning Secretary for approval within 4 months of the date of this consent, unless otherwise agreed by the Planning Secretary;
 - (b) describe the measures that would be implemented to ensure compliance with the noise criteria and operating conditions in this consent;
 - (c) describe the proposed noise management system in detail including the mitigation measures that would be implemented to minimise noise during construction and operations, including on and off site road noise generated by vehicles associated with the development; and
 - (d) include a monitoring program that:
 - uses attended monitoring to evaluate the compliance of the development against the noise criteria in this consent;
 - evaluates and reports on:
 - the effectiveness of the on-site noise management system; and
 - compliance against the noise operating conditions; and
 - defines what constitutes a noise incident, and includes a protocol for identifying and notifying the Department and relevant stakeholders of any noise incidents.

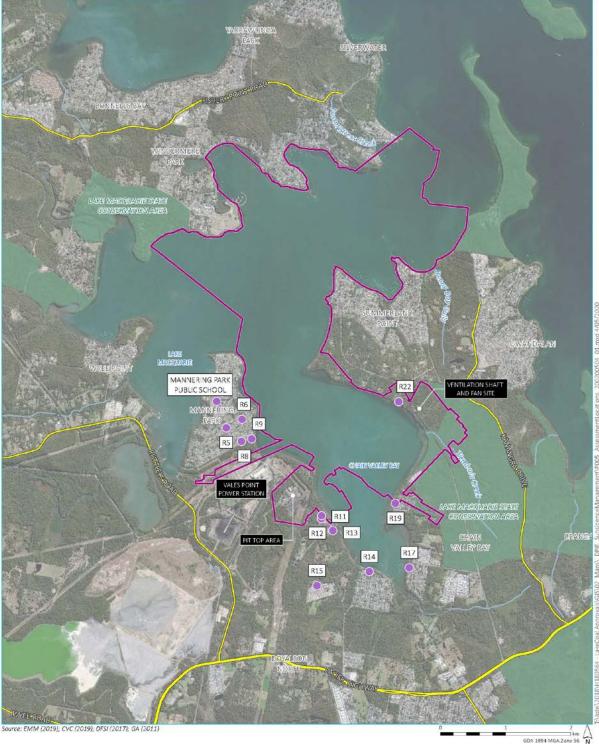
The Applicant must implement the Noise Management Plan as approved by the Planning Secretary.

AIR QUALITY

Odour

10. The Applicant must ensure that no offensive odours are emitted from the site, as defined under the POEO Act.

APPENDIX 6 NOISE RECEIVER LOCATIONS



GDA 1994 MGA Zone 56 N Assessment locations

KEY

Assessment location

Chain Valley Colliery development consent boundary

Main road

Watercourse/drainage line

NPWS reserve

Chain Valley Colliery Modification 3



Figure 1: Noise Receiver Locations

APPENDIX 8 NOISE COMPLIANCE ASSESSMENT

Applicable Meteorological Conditions

- 1. The noise criteria in Table 1 of the conditions are to apply under all meteorological conditions except the following:
 - (a) during periods of rain or hail;
 - (b) average wind speed at microphone height exceeds 5 m/s;
 - (c) wind speeds greater than 3 m/s measured at 10 m above ground level; or
 - (d) temperature inversion conditions greater than 3°C/100 m.

Determination of Meteorological Conditions

2. Except for wind speed at microphone height, the data to be used for determining meteorological conditions must be that recorded by the meteorological station described in condition 14 of schedule 3.

Compliance Monitoring

- 3. Attended monitoring is to be used to evaluate compliance with the relevant conditions of this consent.
- 4. This monitoring must be carried out at least 4 times in each calendar year (ie at least once every 3 months), unless the Planning Secretary directs otherwise.
- 5. Unless otherwise agreed with the Planning Secretary, this monitoring is to be carried out in accordance with the relevant requirements for reviewing performance set out in the *NSW Industrial Noise Policy* (as amended from time to time), in particular the requirements relating to:
 - (a) monitoring locations for the collection of representative noise data;
 - (b) meteorological conditions during which collection of noise data is not appropriate;
 - (c) equipment used to collect noise data, and conformity with Australian Standards relevant to such equipment; and
 - (d) modifications to noise data collected, including for the exclusion of extraneous noise and/or penalties for modifying factors apart from adjustments for duration.

Appendix C



Licence - 1770



Protection of the Environment Operations (Waste) Regulation 2014.

L5 Noise limits

L5.1 Noise generated at the premises that is measured at each noise monitoring point established under this licence must not exceed the noise levels specified in Column 4 of the table below for that point during the corresponding time periods specified in Column 1 when measured using the corresponding measurement parameters listed in Column 2.

POINT 12

Time period	Measurement parameter	Measurement frequency	Noise level dB(A)
Day	Day-LAeq (15 minute)	-	49
Evening	Evening-LAeq (15 minute)	-	49
Night	Night-LAeq (15 minute)	-	49
Night	Night-LA1 (1 minute)	-	54

POINT 13

Time period	Measurement parameter	Measurement frequency	Noise level dB(A)
Day	Day-LAeq (15 minute)	-	49
Evening	Evening-LAeq (15 minute)	-	49
Night	Night-LAeq (15 minute)	-	49
Night	Night-LA1 (1 minute)	-	53

POINT 14

Time period	Measurement parameter	Measurement frequency	Noise level dB(A)
Day	Day-LAeq (15 minute)	-	43
Evening	Evening-LAeq (15 minute)	-	43
Night	Night-LAeq (15 minute)	-	43
Night	Night-LA1 (1 minute)	-	49

Licence - 1770



POINT 16

Time period	Measurement parameter	Measurement frequency	Noise level dB(A)
Day	Day-LAeq (15 minute)	-	36
Evening	Evening-LAeq (15 minute)	-	36
Night	Night-LAeq (15 minute)	-	36
Night	Night-LA1 (1 minute)	-	45

POINT 20

Time period	Measurement parameter	Measurement frequency	Noise level dB(A)
Day	Day-LAeq (15 minute)	-	37
Evening	Evening-LAeq (15 minute)	-	37
Night	Night-LAeq (15 minute)	-	37
Night	Night-LA1 (1 minute)	-	45

POINT 23

Time period	Measurement parameter	Measurement frequency	Noise level dB(A)
Day	Day-LAeq (15 minute)	-	46
Evening	Evening-LAeq (15 minute)	-	46
Night	Night-LAeq (15 minute)	-	36
Night	Night-LA1 (1 minute)	-	45

POINT 9

Time period	Measurement parameter	Measurement frequency	Noise level dB(A)
Day	Day-LAeq (15 minute)	-	38
Evening	Evening-LAeq (15 minute)	-	38
Night	Night-LAeq (15 minute)	-	38
Night	Night-LA1 (1 minute)	-	45

L5.2 The licensee must ensure that noise generated on the premises does not exceed:

Licence - 1770



a) 35 LAeq(15min) during the day, evening or night at any privately owned land nearest to the residence apart from those receivers identified in Condition 5.1; and

b) 45 LA1(1min) during the night at any privately owned land nearest to the residence apart from those receivers identified in Condition 5.1.

- Note: The licensee may provide to the EPA written evidence of any agreement with a landholder which is subject to the above noise limits. The written evidence may be submitted with a licence variation to remove the landholder from the above tables.
- L5.3 For the purpose of condition L5.1 and condition L5.2:

(a) Day is defined as the period from 7am to 6pm Monday to Saturday and 8am to 6pm Sunday and public holidays;

(b) Evening is defined as the period 6pm to 10pm, and

(c) Night is defined as the period from 10pm to 7am Monday to Saturday and 10pm to 8am Sunday and public holidays.

- L5.4 The noise limits set out in condition L5.1 and condition L5.2 apply under all meterorological conditions except for any one of the following:
 - (a) Wind speeds greater than 3 metres/second at 10 metres above ground level; or

(b) Stability category F temperature inversion conditions and wind speeds greater than 2 metres/second at 10 metres above ground level; or

- (c) Stability category G temperature inversion conditions.
- L5.5 For the purpose of condition L5.4:

(a) the meteorological data to be used for determining meteorological conditions is the data recorded at the meteorological station identified in this licence as EPA Identification Point 26.
(b) Stability category temperature inversion conditions are to be determined by the sigma-theta method referred to in Part E4 of Appendix E to the *NSW industrial Noise Policy* (EPA 2000)

- Note: The weather station must be designed, commissioned and operated in a manner to obtain the necessary parameters required under the above condition.
- L5.6 For the purpose of determining the noise generated at the premises the licensee must use a Class 1 or Class 2 noise monitoring device as defined by AS IEC61672.1 and AS IEC61672.2-2004, or other noise monitoring equipment accepted by the EPA in writing.
- L5.7 To determine compliance:

1. With the $L_{Aeq(15 min)}$ noise limits in condition L5.1 and condition L5.2, the licensee must locate noise monitoring equipment;

(a) within 30 metres of a dwelling facade (but not closer than 3 metres) where any dwelling on the property is situated more then 30 metres from the property boundary that is closest to the premises;

(b) approximately on the boundary where any dwelling is situated 30 metres or less from the property boundary that is closest to the premises, or, where applicable,

Licence - 1770



(c) within approximately 50 metres if the boundary of a national park or nature reserve.

2. With the LA1(1 minute) noise limits in condition L5.1 and L5.2, the noise monitoring equipment must be located within 1 metre of a dwelling facade.

3. With the noise limits in condition L5.1 and condition L5.2, the noise monitoring equipment must be located;

(a) at the most affected point at a location where there is no dwelling at the location, or

(b) at the most affected point within an area at a location prescribed by conditions L5.7 1(a) or L5.7 1(b).

- L5.8 A non-compliance of condition L5.1 or condition L5.2 will still occur where noise generated from the premises in excess of the appropriate limit is measured;a) at a location other than an area prescribed by conditions L5.7 1(a) and L5.7 1(b), and /orb) at a point other than the most affected point at a location.
- L5.9 For the purposes of determining the noise generated at the premises the modification factors in Section 4 of the NSW Industrial Noise Policy must be applied, as appropriate, to the noise levels measured by the noise monitoring equipment.

4 Operating Conditions

O1 Activities must be carried out in a competent manner

O1.1 Licensed activities must be carried out in a competent manner.

This includes:

a) the processing, handling, movement and storage of materials and substances used to carry out the activity; and

b) the treatment, storage, processing, reprocessing, transport and disposal of waste generated by the activity.

O2 Maintenance of plant and equipment

- O2.1 All plant and equipment installed at the premises or used in connection with the licensed activity: a) must be maintained in a proper and efficient condition; and
 - b) must be operated in a proper and efficient manner.

O3 Dust

- O3.1 The premises must be maintained in a condition which minimises or prevents the emission of dust on or from the premises.
- O3.2 Activities occurring in or on the premises must be carried out in a manner that will minimise the generation of wind-blown or traffic generated dust.

Licence - 1770



M3 Testing methods - concentration limits

M3.1 Monitoring for the concentration of a pollutant emitted to the air required to be conducted by this licence must be done in accordance with:

a) any methodology which is required by or under the Act to be used for the testing of the concentration of the pollutant; or

b) if no such requirement is imposed by or under the Act, any methodology which a condition of this licence requires to be used for that testing; or

c) if no such requirement is imposed by or under the Act or by a condition of this licence, any methodology approved in writing by the EPA for the purposes of that testing prior to the testing taking place.

- Note: The *Protection of the Environment Operations (Clean Air) Regulation 2010* requires testing for certain purposes to be conducted in accordance with test methods contained in the publication "Approved Methods for the Sampling and Analysis of Air Pollutants in NSW".
- M3.2 Subject to any express provision to the contrary in this licence, monitoring for the concentration of a pollutant discharged to waters or applied to a utilisation area must be done in accordance with the Approved Methods Publication unless another method has been approved by the EPA in writing before any tests are conducted.

M4 Environmental monitoring

Requirement to monitor noise

M4.1 To determine compliance with condition L5.1, attended noise monitoring must be undertaken in accordance with conditions L5.7 and L5.8, and

(a) at each one of the locations listed in condition L5.1;

(b) occur quarterly within the reporting period of the Environment Protection Licence with at least 2 months between monitoring periods;

(c) occur during each day, evening and night period as defined in the NSW Industrial Noise Policy (EPA 2000) for a minimum of 15 minutes for three of the quarters;

(d) the night time 15 minute attended monitoring in accordance with c) must be undertaken between the hours of 1am and 4am;

(e) the night time LA1 (1 min) attended monitoring in accordance with c) must be undertaken between the hours of 1am and 4am;

(f) one quarterly monitoring must occur during each day, evening and night period as defined in the NSW Industrial Noise Policy (EPA 2000) for a minimum of 1.5 hours during the day; 30 minutes during the evening; and 1 hours during the night, and

(g) each quarterly monitoring must be undertaken on a different day(s) of the week not including Saturdays, Sundays and public holidays; and

(h) these monitoring conditions take effect in the 2015 Reporting period.

Note: The intention of this condition is that quarterly monitoring be undertaken at each sensitive receiver. That at each sensitive receiver monitoring is undertaken over a range of different days excluding





weekends and public holidays during the reporting period so as to be representative of operating hours. That night time 15 minute attended monitoring and the LA1 (1min) monitoring for three of the quarters be undertaken at worst case being the most stable atmospheric conditions and when noise would be most intrusive to sleep. All of the sensitive receivers do not have to be monitored on the same day, evening and night for sub condition f.

M4.2 For the Annual Reporting Period ending March 2015 the EPA will accept all monitoring required by the current Department of Planning and Environment consent (usually quarterly monitoring for noise as dB(A) Leq15minutes) for compliance with noise monitoring requirements in this licence, as a single report attached to the Annual Return for the premises.

M5 Weather monitoring

M5.1 At the point(s) identified below, the licensee must monitor (by sampling and obtaining results by analysis) the parameters specified in Column 1 of the table below, using the corresponding sampling method, units of measure, averaging period and sampling frequency, specified opposite in the Columns 2, 3, 4 and 5 respectively.

POINT 26

Parameter	Sampling method	Units of measure	Averaging period	Frequency
Rainfall	AM-4	millimetres	24 hours	Continuous
Wind Direction at 10 metres	AM-2 & AM-4	Degrees	1 hour	Continuous
Wind Speed	AM-2 & AM-4	metres per second	1 hour	Continuous
Temperature at 10 metres	AM-4	degrees Celsius	1 hour	Continuous
Sigma Theta	AM-2 & AM-4	Degrees	15 minutes	Continuous
Relative humidity	AM-4	percent	1 hour	Continuous

M6 Recording of pollution complaints

M6.1 The licensee must keep a legible record of all complaints made to the licensee or any employee or agent of the licensee in relation to pollution arising from any activity to which this licence applies.

M6.2 The record must include details of the following:

a) the date and time of the complaint;

b) the method by which the complaint was made;

c) any personal details of the complainant which were provided by the complainant or, if no such details were provided, a note to that effect;

d) the nature of the complaint;

e) the action taken by the licensee in relation to the complaint, including any follow-up contact with the

Appendix D Calibration certificates

CERTIFICATE OF CALIBRATION

CERTIFICATE NO: C28053

EQUIPMENT TESTED: Sound Level Calibrator

Manufacturer: Type No: Owner: Svantek SV-36 Serial No: 79952 EMM Consulting Pty Ltd L3, 175 Scott Street Newcastle, NSW 2300

Tests Performed: . Measured output pressure level was found to be:

Parameter	Pre-Adj	Adj Y/N	Output: (db re 20 µPa)	Frequency: (Hz)	THD&N (%)
Level 1:	NA	N	94.13	1000.00	1.26
Level 2:	NA	N	114.04	1000.00	0.50
Uncertainty: Uncertainty (at 95	% c l) k=2		±0.11 dB	±0.05%	±0.20 %
Chief and a chief (at be	70 0.1.) K-2				

CONDITIONS OF TEST:

Ambient Pressure:995hPa ±1.5 hPaRelative Humidity:57% ±5%Temperature:24 °C ±2° C

Date of Calibration: 15/10/2020

Issue Date: 16/10/2020

Hein Soe

Acu-Vib Test Procedure: AVP02 (Calibrators)

Test Method: AS IEC 60942 - 2017 CHECKED BY: AUTHORISED SIGNATURE:

Accredited for compliance with ISO/IEC 17025 - Calibration

Results of the tests, calibration and/or measurements included in this document are traceable to SI units through reference equipment that has been calibrated by the Australian National Measurement Institute or other NATA accredited laboratories demonstrating traceability.

The uncertainties quoted are calculated in accordance with the methods of the ISO Guide to the Uncertainty of Measurement and quoted at a coverage factor of 2 with a confidence interval of approximately 95%.



Accredited Lab. 9262 Acoustic and Vibration Measurements



HEAD OFFICE Unit 14, 22 Hudson Ave. Castle Hill NSW 2154 Tel: (02) 96808133 Fax: (02)96808233 Mobile: 0413 809806 Web site: www.acu-vib.com.au

> Page 1 of 2 AVCERT02 Rev.1.6 25.08.20







CERTIFICATE OF CALIBRATION

CALIBRATION OF

Sound Level Meter: Microphone: PreAmplifier: Supplied Calibrator: Brüel & Kjær Type 2250 Brüel & Kjær Type 4189 Brüel & Kjær Type ZC-0032 None BZ7222 Version 4.7.6

Software version: Instruction manual: BZ7222 Version 4.7.6 BE1712-22

CUSTOMER

EMM Consulting Ground Floor, Suite 1 20 Chandos Street 2065 St Leonards New South Wales, Australia

CALIBRATION CONDITIONS

Preconditioning:4 hours at $23^{\circ}C \pm 3^{\circ}C$ Environment conditions:See actual values in sections.

SPECIFICATIONS

The Sound Level Meter Brüel & Kjær Type 2250 has been calibrated in accordance with the requirements as specified in IEC 61672-1:2013 class 1. Procedures from IEC 61672-3:2013 were used to perform the periodic tests. The accreditation assures the traceability to the international units system SI.

PROCEDURE

The measurements have been performed with the assistance of Brüel & Kjær Sound Level Meter Calibration System 3630 with application software type 7763 (version 8.2 - DB: 8.20) by using procedure B&K proc 2250, 4189 (IEC 61672:2013).

RESULTS

Calibration Mode: Calibration as received.

The reported expanded uncertainty is based on the standard uncertainty multiplied by a coverage factor k = 2 providing a level of confidence of approximately 95 %. The uncertainty evaluation has been carried out in accordance with EA-4/02 from elements originating from the standards, calibration method, effect of environmental conditions and any short time contribution from the device under calibration.

Date of calibration: 2020-11-26

rsen Lene Petersen

Calibration Technician

No: CDK2007931

Page 1 of 12

No: 3029363 Id: -No: 3260501 No: 30109

Pattern Approval:

Type 2250 has been cali

Date of issue: 2020-11-26

Erik Bruus

Approved Signatory

CERTIFICATE OF CALIBRATION

B&K

2250

4189

CERTIFICATE NO.: SLM 26291 & FILT 5615

2759405

2888134

2759405

Jack Kiel

05/02/2020

Serial No:

Serial No:

Serial No:

Serial No: 16037

Equipment Description: Sound Level Meter

Manufacturer: Model No:

Microphone Type: Preamplifier Type:

ZC0032

1/3 Octave

Filter Type:

Comments:

Owner:

EMM Consulting Level 3, 175 Scott Street Newcastle, NSW 2300

(See over for details)

All tests passed for class 1.

Ambient Pressure:

1007 hPa ±1.5 hPa

Temperature:

24 °C ±2° C Relative Humidity: 53% ±5%


Issue Date:

Date of Calibration: 05/02/2020 Acu-Vib Test Procedure: AVP10 (SLM) & AVP06 (Filters)

CHECKED BY:

AUTHORISED SIGNATURE:

Accredited for compliance with ISO/IEC 17025 - Calibration The results of the tests, calibration and/or measurements included in this document are traceable to Australian/national standards.





HEAD OFFICE Unit 14, 22 Hudson Ave. Castle Hill NSW 2154 Tel: (02) 96808133 Fax: (02)96808233 Mobile: 0413 809806 web site: www.acu-vib.com.au

Accredited Lab. No. 9262 Acoustic and Vibration Measurements

Page 1 of 2 AVCERT10 Rev. 1.3 15.05.18

