

# **Chain Valley Colliery**

## Quarterly attended noise monitoring - Q3 2022

Prepared for Great Southern Energy Pty Ltd (trading as Delta Coal)

November 2022

# **Chain Valley Colliery**

## Quarterly attended noise monitoring - Q3 2022

Great Southern Energy Pty Ltd (trading as Delta Coal)

E220750 RP2

November 2022

Version	Date	Prepared by	Approved by	Comments
2	1 November 2022	Teanuanua Villierme	Tony Welbourne	Final

Approved by

J. Weller

Tony Welbourne Associate Director 1 November 2022

Level 3 175 Scott Street Newcastle NSW 2300

This report has been prepared in accordance with the brief provided by Great Southern Energy Pty Ltd (trading as Delta Coal) and has relied upon the information collected at the time and under the conditions specified in the report. All findings, conclusions or recommendations contained in the report are based on the aforementioned circumstances. The report is for the use of Great Southern Energy Pty Ltd (trading as Delta Coal) and no responsibility will be taken for its use by other parties. Great Southern Energy Pty Ltd (trading as Delta Coal) may, at its discretion, use the report to inform regulators and the public.

© Reproduction of this report for educational or other non-commercial purposes is authorised without prior written permission from EMM provided the source is fully acknowledged. Reproduction of this report for resale or other commercial purposes is prohibited without EMM's prior written permission.

#### E220750 | RP2 | v2

# TABLE OF CONTENTS

1	Introd	Introduction						
2	Noise	limits	2					
	2.1	Operational and sleep disturbance noise limits	2					
	2.2	CVC long term goals	3					
	2.3	Modifying factors	4					
3	Asses	sment methodology	5					
	3.1	Attended noise monitoring	5					
	3.2	Instrumentation	6					
	3.3	Determination of stability category	8					
4	4 Review of data and discussion							
5	5 Conclusion							
References								

## Appendices

Appendix A	Glossary of acoustic terms	A.1
Appendix B	Project approval extract	B.1
Appendix C	EPL extract	C.1
Appendix D	Calibration certificates	D.1

### Tables

Table 2.1	Noise limits	2
Table 2.2	Standard and noise-enhancing meteorological conditions	3
Table 2.3	CVC long-term goals	3
Table 3.1	Attended noise monitoring locations	5
Table 3.2	Stability categories and temperature lapse rates	8
Table 4.1	CVC attended noise monitoring results – Q3 2022	10
Table A.1	Glossary of acoustic terms	A.2
Table A.2	Perceived change in noise	A.3

## Figures

Figure 3.1	Site boundary and noise monitoring locations	7
Figure A.1	Common noise levels	A.3

#### E220750 | RP2 | v2

## **1** Introduction

EMM Consulting Pty Limited (EMM) was engaged to undertake operator-attended noise surveys on behalf of Great Southern Energy Pty Ltd (Delta Coal).

The purpose of the noise monitoring was to address requirements of the approved Chain Valley Colliery Noise Management Plan (NMP), prepared to satisfy the requirements of the Development Consent SSD-5465 (DC) and Environment Protection License (EPL) 1770.

Compliance noise monitoring is required to occur on a quarterly basis for Chain Valley Colliery (CVC or the site). This report presents the results and findings for the third quarter (Q3) of 2022 from attended noise monitoring conducted on 7, 12 and 15 September 2022.

The following material was referenced as part of this assessment:

- NSW Department of Planning, Industry and Environment (DPIE), Development Consent SSD-5465, as modified (Modification 4) July 2021 (current as of the monitoring date 7 September 2022);
- NSW Environment Protection Authority (EPA), Environment Protection License 1770, as varied on 10 August 2022 (current as of the monitoring date 7 September 2022);
- Chain Valley Colliery and Mannering Colliery Noise Management Plan (NMP) (approved 19 April 2022) updated following CVC Modification 4 (Mod 4) approval;
- NSW EPA, Industrial Noise Policy (INP), 2000;
- NSW EPA, Industrial Noise Policy application notes, 2017; and
- NSW EPA, Noise Policy for Industry (NPfl), 2017.

A glossary of acoustic terms relevant to this report is provided in Appendix A.

## 2 Noise limits

## 2.1 Operational and sleep disturbance noise limits

Noise limits for CVC are provided in Table 1, Condition 7 of Schedule 3 of the DC and Conditions L5.1 and L5.2 of the EPL. Extracts of DC and EPL sections pertaining to noise are provided in Appendix B and Appendix C, respectively. Assessment locations and relevant noise limits are summarised in Table 2.1.

#### Table 2.1 Noise limits

Assessment location	Day L <sub>Aeq,15min</sub> , dB	Evening L <sub>Aeq,15min</sub> , dB	Night L <sub>Aeq,15min</sub> , dB	Night L <sub>A1,1min</sub> , dB
R8 (EPL Point 9)	38	38	38	45
R11 (EPL Point 12)	49	49	49	54
R12 (EPL Point 13)	49	49	49	53
R13 (EPL Point 14)	43	43	43	49
R15 (EPL Point 16)	36	36	36	45
R19 (EPL Point 20)	37	37	37	45
R22 (EPL Point 23)	46	46	46	46
All other privately-owned land	35	35	35	45

Appendix 8 of the DC states meteorological conditions under which noise limits do not apply as follows:

- during periods of rain or hail;
- average wind speed at microphone height exceeds 5 m/s;
- wind speeds greater than 3 m/s at 10 m above ground level; or
- temperature inversion conditions greater than 3°C/100 m.

Condition L5.4 of the EPL states meteorological conditions under which noise limits do not apply as follows:

- wind speeds greater than 3 m/s at 10 m above ground level;
- stability category F temperature inversion conditions and wind speeds greater than 2 m/s at 10 m above ground level;
- stability category G temperature inversion conditions; or
- as defined under the NPfI.

The last point refers to 'very noise-enhancing' conditions which are considered outside the 'standard' or 'noiseenhancing' meteorological conditions defined in Table D1 of Fact Sheet D of the NPfI. Table D1 of the NPfI is reproduced in Table 2.2.

#### Table 2.2 Standard and noise-enhancing meteorological conditions

Meteorological conditions	Meteorological parameters					
Standard meteorological conditions	Day/evening/night: stability categories A-D with wind speed up to 0.5 m/s at 10 m above ground level.					
Noise-enhancing meteorological conditions	Day/evening: stability categories A-D with wind light winds (up to 3 m/s at 10 m above ground level).					
	Night: stability categories A-D with light winds (up to 3 m/s at 10 m above ground level) and/or stability category F with winds up to 2 m/s at 10 m above ground level.					

#### Source: NPfl (EPA 2017).

Further, Fact Sheet E of the NPfI (point 6 of Section E1) provides additional guidance on monitoring the performance of a site against 'suitable' noise limits placed in the consent/environment protection licence. Noise limits are based on 'achievable' noise levels under the 'standard' and/or 'noise-enhancing' meteorological conditions (refer to Table 2.2). Where meteorological conditions are considered 'very noise-enhancing', a positive adjustment of 5 dB applies to noise limits for 'standard' or 'noise-enhancing' meteorological conditions.

In accordance with the NPfI and for consistency between the DC and EPL, where 'very noise-enhancing' meteorological conditions were present during a noise survey, a positive adjustment of 5 dB has been applied to the noise limits stated in the DC and EPL (refer to Table 2.1). This approach means that noise limits will always be applicable, with or without a positive adjustment of 5 dB, depending on whether meteorological conditions are 'very noise-enhancing' or not.

For this assessment, the measured  $L_{Amax}$  has been used as a conservative estimate of  $L_{A1,1min}$ . The INP application notes (EPA 2017) state that the EPA accepts sleep disturbance analysis based on either  $L_{A1,1min}$  or  $L_{Amax}$  metrics, with the  $L_{Amax}$  resulting in a more conservative assessment of site noise emissions.

The DC and EPL state that all modifying factor adjustments must be applied as appropriate to the measured site noise levels before comparison to the relevant noise limits, where applicable. Fact Sheet C of the NPfI outlines the method for assessing the presence of noise with annoying characteristics and applying the relevant modifying factor adjustment(s) to measured site noise at a residential receiver.

## 2.2 CVC long term goals

Long-term goals for CVC are provided in Condition 8(d) of Schedule 3 of the DC, which states:

8. The Applicant must:

(d) use its best endeavours to achieve the long-term noise goals in Table 2, where reasonable and feasible, and report on progress towards achieving these goals in each Annual Review;

The long-term goals for CVC in Table 2 of the DC are summarised in Table 2.3 for the relevant assessment locations.

#### Table 2.3CVC long-term goals

Assessment location	Day L <sub>Aeq,15min</sub> , dB	Evening L <sub>Aeq,15min</sub> , dB	Night L <sub>Aeq,15min</sub> , dB
R11 (EPL Point 12)	41	41	41
R12 (EPL Point 13)	41	41	41

#### Table 2.3CVC long-term goals

Assessment location	Day L <sub>Aeq,15min</sub> , dB	Evening L <sub>Aeq,15min</sub> , dB	Night L <sub>Aeq,15min</sub> , dB
R13 (EPL Point 14)	41	41	41
R22 (EPL Point 23)	40	40	40

As stated in Appendix 9 of the DC, Delta Coal is committed to the progressive implementation of feasible measures to target long-term noise goals which are designed to reduce noise emissions from CVC. For the purpose of this compliance noise monitoring assessment, site L<sub>Aeq,15min</sub> noise contributions have also been compared to the long-term goals in Section 4, where relevant.

## 2.3 Modifying factors

Assessment and reporting of modifying factors has been done in accordance with Fact Sheet C of the NPfl.

# **3** Assessment methodology

## 3.1 Attended noise monitoring

To quantify noise emissions from CVC, attended noise measurements were made at representative locations, in accordance with the NMP.

Attended noise monitoring locations as per the NMP, and their coordinates are listed in Table 3.1 and are shown in Figure 3.1.

Attended noise	Assessment location	Description	Coordinates (MGA56)			
monitoring location			Easting	Northing		
ATN001	R8 (EPL Point 9)	Griffith Street, Mannering Park	363990	6330529		
ATN002	R11 (EPL Point 12)	Lakeshore Avenue, Kingfisher Shores	365218	6329388		
ATN003	R15 (EPL Point 16)	Short Street, Macquarie Shores	365165	6328323		
ATN004	R14	Lloyd Avenue, Chain Valley Bay	365949	6328530		
ATN005	R17	Teragalin Drive, Chain Valley Bay	366560	6328590		
ATN006	R19 (EPL Point 20)	Sunset Parade, Chain Valley Bay	366305	6329321		
ATN007 <sup>1</sup>	R22 (EPL Point 23)	Cams Boulevard, Chain Valley Bay	366425	6331135		
R12	R12 (EPL Point 13)	Lakeshore Avenue, Kingfisher Shores	365185	6329352		
R13	R13 (EPL Point 14)	Karoola Avenue, Kingfisher Shores	365391	6329169		

#### Table 3.1 Attended noise monitoring locations

Notes: 1. Due to access issues, noise monitoring for ATN007 was conducted at an intermediate location within the site boundary and site noise contributions were calculated back to R22 (EPL Point 23).

Condition M4.1 of the EPL specifies additional noise monitoring requirements to determine compliance, including the following:

- locations of monitoring EPL points listed in Table 3.1;
- frequency of monitoring quarterly and at least two months between monitoring periods;
- periods of monitoring:
  - for three out of four quarterly periods each day, evening and night periods for a minimum of 15 minutes.
     Night period monitoring must be undertaken between the hours of 1 am and 4 am; and
  - for one out of four quarterly periods day period monitoring must be undertaken for a minimum of 1.5 hours (six 15-minute periods); evening period monitoring must be undertaken for a minimum of 30 minutes (two 15-minue periods); night period monitoring must be undertaken for a minimum of 1 hour (four 15-minute periods).
- days of monitoring each quarterly monitoring must be undertaken on a different day of the week excluding Saturday, Sundays and public holidays.

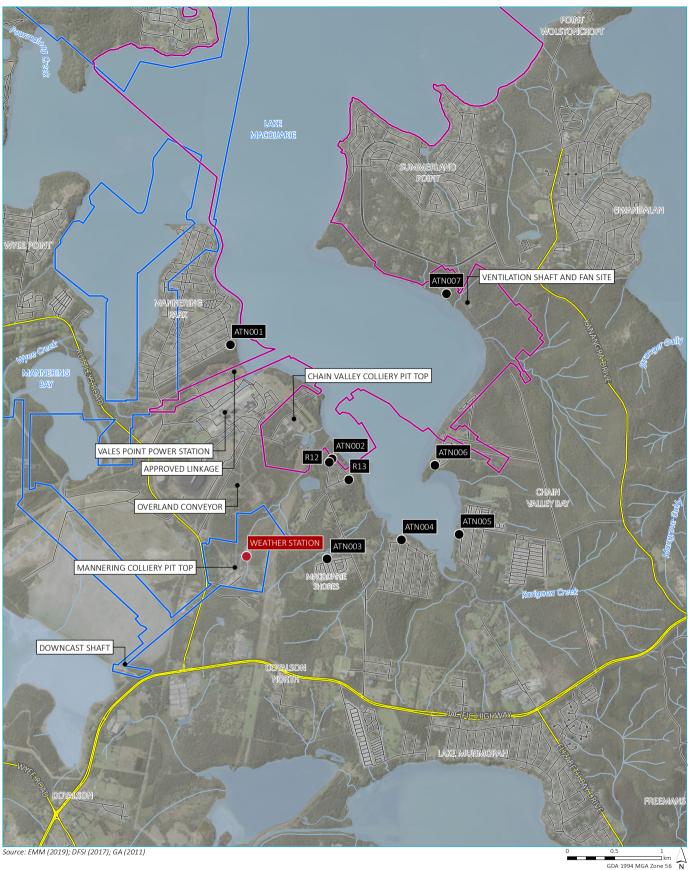
In accordance with the preceding, this round of quarterly attended noise monitoring (Q3 2022) was undertaken on Wednesday 7, Monday 12 and Thursday 15 September 2022 which is more than two months since the last quarterly round of monitoring (Q2 2022) conducted on Monday 20 and Wednesday 22 June 2022.

As per the NMP, attended noise monitoring is scheduled considering the occurrence of regular operations at CVC. Noise monitoring avoids scheduled down-time or maintenance. Regular operations were occurring during this round (Q3 2022) of noise monitoring.

## 3.2 Instrumentation

Two Brüel & Kjær (B&K) 2250 Type 1 sound analysers (s/n 2759405 and s/n 3029363) were used to conduct 15minute attended measurements and record one-third octave frequency and statistical noise indices. The sound analysers were calibrated before and on completion of each measurement using a Svantek Type SV 36 calibrator (s/n 79952). Instrumentation calibration certificates are provided in Appendix D.

Where possible throughout each measurement, the operator has quantified separately site noise and other significant sources. This was done by matching audible sounds with the sound analyser response (where applicable) and/or via post-analysis of data (eg low-pass filtering).



**a** 

Chain Valley Colliery development consent boundaryMannering Colliery project approval boundary

Noise monitoring location

Weather station

- ----- Main road ----- Local road
- Watercourse/drainage line
  - Waterbody

Site boundary and noise monitoring locations

Chain Valley Colliery noise monitoring Figure 3.1



## 3.3 Determination of stability category

For the purpose of this assessment and as required by the DC, EPL and NMP, stability categories were determined for each 15-minute attended monitoring period. The stability category data for the monitoring period as well as the average wind data (speed and direction) were obtained from MC's weather station located to the south of the site (refer to Figure 3.1).

The stability categories and associated ranges in temperature lapse rates are presented in Table 3.2.

#### Table 3.2 Stability categories and temperature lapse rates

Stability category	Temperature lapse rate (ΔT) (°C/100 m)	
A	ΔT < -1.9	
В	-1.9 ≤ ΔT < -1.7	
С	-1.7 ≤ ΔT < -1.5	
D	-1.5 ≤ ΔT < -0.5	
E	-0.5 ≤ ΔT < 1.5	
F	$1.5 \leq \Delta T < 4.0$	
G	$\Delta T \ge 4.0$	

Source: NPfl (EPA 2017).

## **4 Review of data and discussion**

Noise levels from CVC were determined for each measurement using in-field observations and post-analysis of data as required (eg removing higher frequencies that are not mine related). Attended noise monitoring was completed on 7, 12 and 15 September. Monitoring occurred at all locations for 15 minutes during the day, evening and night periods as per the EPL. Results for this Q3 2022 attended noise survey are summarised in Table 4.1.

Meteorological data for the monitoring period was sourced from Mannering Colliery's weather station to determine if a positive adjustment of 5 dB to the noise limits was applicable due to 'very noise-enhancing' meteorological conditions as per the NPfI. Meteorological conditions were 'standard' or 'noise-enhancing' at the time of the monitoring and, in accordance with the NMP, the standard noise limits shown in Table 2.1 applied for all 28 measurements.

Site noise was inaudible during 23 of the 28 measurements. Typically, when a particular source is not audible above local ambient noise, the likely contribution of that source is at least 10 dB below the measured background (LA90) level. For all the measurements where site noise was inaudible, the measured LA90 was not more than 10 dB above the relevant  $L_{Aeg,15min}$  limit.

At the noise monitoring locations where site noise was audible, ATN007 (R22) and R12 (during the night measurement only), CVC noise contributions were below relevant limits.

With regard to LFN modifying factor adjustments, these have not been applied to locations where CVC was inaudible. Measured site noise levels exceeded the relevant LFN threshold levels during the day, evening and night period measurements at ATN007 (R22). Therefore, in accordance with the NPfI, a 2 dB positive adjustment was applied to the estimated site  $L_{Aeq,15min}$  for the day period measurement and a 5 dB positive adjustment was applied to the estimated site  $L_{Aeq,15min}$  contributions for the evening and night period measurements (as shown in Table 4.1).

Site  $L_{Aeq,15min}$  noise levels were also compared to the long-term noise goals (refer to Table 2.3) for the relevant locations (ie R11, R12, R13 and R22). Site  $L_{Aeq,15min}$  measured at ATN002 (R11), R12 and R13 satisfied the relevant long-term goals during the day, evening and night periods. At ATN007 (R22), the site  $L_{Aeq,15min}$  exceeded the relevant long-term goal by 1, 2 and 3 dB during the day, evening and night period measurements respectively.

					Total r	ioise lev	els, dB			Site	levels,	dB		e limits, dB	Meteorological conditions <sup>3</sup>	Exceedance, dB	Comments
Location	Date	Start time	L <sub>Amin</sub>	L <sub>A90</sub>	L <sub>Aeq</sub>	L <sub>A10</sub>	L <sub>A1</sub>	L <sub>Amax</sub>	L <sub>Ceq</sub>	Mod. factor	L <sub>Aeq</sub>	L <sub>Amax</sub> 2	L <sub>Aeq</sub>	L <sub>Amax</sub> <sup>2</sup>	Very noise- enhancing?		
ATN001	12/9	13.57 (Day)	39	41	51	45	64	76	64	Nil	IA	N/A	38	N/A	2.2 m/s @ 135° SC A No	Nil	<b>CVC inaudible</b> . Vales Point Power Station (VPPS) hum, insects, frogs and bird noise consistently audible. Resident noise, distant traffic and traffic passbys occasionally audible.
ATN001	12/9	19:26 (Eve.)	40	41	52	47	67	75	62	Nil	IA	N/A	38	N/A	1.0 m/s @ 254° SC E No	Nil	<b>CVC inaudible</b> . VPPS hum, insects and frogs consistently audible. Bird noise, Resident noise, distant traffic and traffic passbys occasionally audible.
ATN001	15/9	1:36 (Night)	41	43	44	45	47	57	63	Nil	IA	IA	38	45	1.2 m/s @ 38° SC F No	Nil	<b>CVC inaudible</b> . VPPS hum consistently audible. Distant traffic and wind in foliage occasionally audible.
ATN002	12/9	16:45 (Day)	46	48	51	53	58	70	63	Nil	IA	N/A	49	N/A	0.5 m/s @ 103° SC A No	Nil	<b>CVC inaudible</b> . Resident noise, bird noise and distant traffic consistently audible. Traffic passbys, pedestrians and dogs barking occasionally audible.
ATN002	7/9	20:38 (Eve.)	37	39	43	43	53	66	61	Nil	IA	N/A	49	N/A	1.6 m/s @ 28° SC F No	Nil	<b>CVC inaudible</b> . VPPS hum consistently audible. Insects and frogs consistently audible. Car passby, local traffic and wind in foliage occasionally audible. Aircraft noise audible once.
ATN002	15/9	2:02 (Night)	35	38	39	41	43	57	61	Nil	<38	<38	49	54	2.0 m/s @ 9° SC F No	Nil	<b>CVC forklift briefly audible on one occasion</b> . VPPS hum consistently audible. Insects consistently audible. Wind in foliage and birds occasionally audible.

					Total r	ioise lev	els, dB			Site	e levels,	dB		e limits, dB	Meteorological conditions <sup>3</sup>	Exceedance, dB	Comments
Location	Date	Start time	L <sub>Amin</sub>	L <sub>A90</sub>	L <sub>Aeq</sub>	L <sub>A10</sub>	L <sub>A1</sub>	L <sub>Amax</sub>	L <sub>Ceq</sub>	Mod. factor	L <sub>Aeq</sub>	L <sub>Amax</sub> 2	L <sub>Aeq</sub>	L <sub>Amax</sub> <sup>2</sup>	Very noise- enhancing?		
ATN003	12/9	17:23 (Day)	35	37	42	45	51	63	60	Nil	IA	N/A	36	N/A	0.3 m/s @ 241° SC A No	Nil	<b>CVC inaudible</b> . VPPS hum, insects, frogs, bird noise and distant traffic consistently audible. Resident noise frequently audible.
ATN003	7/9	21:15 (Eve.)	36	38	39	40	42	50	58	Nil	IA	N/A	36	N/A	1.7 m/s @ 36° SC F No	Nil	<b>CVC inaudible</b> . VPPS hum consistently audible. Insects consistently audible. Traffic on Tall Timbers Road frequently audible.
ATN003	7/9	23:30 (Night)	35	37	38	40	43	54	59	Nil	IA	IA	36	45	2.0 m/s @ 46° SC F No	Nil	<b>CVC inaudible</b> . VPPS hum consistently audible. Insects consistently audible. Wind in foliage occasionally audible. Distant traffic audible once.
ATN003	15/9	2:45 (Night)	38	39	41	42	44	62	61	Nil	IA	IA	36	45	0.5 m/s @ 312° SC F No	Nil	<b>CVC inaudible</b> . VPPS hum consistently audible. Insects consistently audible. Water from nearby pond just audible. Aircraft noise audible once.
ATN004	12/9	14:35 (Day)	31	35	53	49	67	76	67	Nil	IA	N/A	35	N/A	2.0 m/s @ 124° SC A No	Nil	<b>CVC inaudible</b> . Insects, frogs and bird noise consistently audible. Resident noise, aircraft noise, distant dogs barking and wind in foliage occasionally audible.
ATN004	12/9	19:01 (Eve.)	28	30	44	38	56	68	60	Nil	IA	N/A	35	N/A	0.5 m/s @ 234° SC E No	Nil	<b>CVC inaudible</b> . VPPS hum, insects and frogs consistently audible. Resident noise, aircraft noise and distant dogs barking occasionally audible.
ATN004	7/9	22:48 (Night)	29	32	34	36	40	47	53	Nil	IA	IA	35	45	1.5 m/s @ 42° SC F No	Nil	<b>CVC inaudible</b> . VPPS hum consistently audible. Insects consistently audible. Distant traffic, birds and wind in foliage occasionally audible.

					Total r	ioise lev	els, dB			Site	e levels,	dB		e limits, dB	Meteorological conditions <sup>3</sup>	Exceedance, dB	Comments
Location	Date	Start time	L <sub>Amin</sub>	L <sub>A90</sub>	L <sub>Aeq</sub>	L <sub>A10</sub>	L <sub>A1</sub>	L <sub>Amax</sub>	L <sub>Ceq</sub>	Mod. factor	L <sub>Aeq</sub>	L <sub>Amax</sub> 2	L <sub>Aeq</sub>	L <sub>Amax</sub> <sup>2</sup>	Very noise- enhancing?		
ATN005	12/9	16:00 (Day)	34	37	47	50	57	74	61	Nil	IA	N/A	35	N/A	1.3 m/s @ 113° SC A No	Nil	<b>CVC inaudible</b> . VPPS hum, insects, frogs and bird noise consistently audible. Traffic passbys frequently audible. Aircraft noise and distant dogs barking occasionally audible.
ATN005	7/9	21:41 (Eve.)	32	34	37	38	41	64	53	Nil	IA	N/A	35	N/A	1.9 m/s @ 40° SC F No	Nil	<b>CVC inaudible</b> . VPPS hum consistently audible. Humming noise consistently audible from NBN node box. Distant and local traffic occasionally audible.
ATN005	7/9	22:00 (Night)	32	33	35	37	39	51	53	Nil	IA	IA	35	45	1.7 m/s @ 34° SC F No	Nil	<b>CVC inaudible</b> . VPPS hum consistently audible. Humming noise consistently audible from NBN node box. Distant and local traffic occasionally audible.
ATN006	12/9	16:20 (Day)	32	35	51	49	65	79	60	Nil	IA	N/A	37	N/A	1.1 m/s @ 121° SC A No	Nil	<b>CVC inaudible</b> . VPPS hum, insects, frogs, bird noise and distant traffic consistently audible. Resident noise frequently audible. Traffic passbys, aircraft noise, pedestrians and dogs barking occasionally audible.
ATN006	12/9	18:00 (Eve.)	31	33	51	40	65	79	57	Nil	IA	N/A	37	N/A	0.3 m/s @ 182° SC D No	Nil	<b>CVC inaudible</b> . VPPS hum, insects, frogs, bird noise, pedestrian noise and distant traffic consistently audible. Dogs barking frequently audible. Aircraft noise occasionally audible.
ATN006	15/9	3:12 (Night)	28	30	33	35	41	62	53	Nil	IA	IA	37	45	0.3 m/s @ 58° SC F No	Nil	<b>CVC inaudible</b> . VPPS hum consistently audible. Birds frequently audible. Distant traffic occasionally audible.

					Total n	ioise lev	vels, dB			Site	e levels,	dB		e limits, dB	Meteorological conditions <sup>3</sup>	Exceedance, dB	Comments
Location	Date	Start time	L <sub>Amin</sub>	L <sub>A90</sub>	L <sub>Aeq</sub>	L <sub>A10</sub>	L <sub>A1</sub>	L <sub>Amax</sub>	L <sub>Ceq</sub>	Mod. factor	L <sub>Aeq</sub>	L <sub>Amax</sub> 2	L <sub>Aeq</sub>	L <sub>Amax</sub> <sup>2</sup>	Very noise- enhancing?		
ATN0074	12/9	15:10 (Day)	49	50	52	53	57	61	71	2	41 (39+2)	N/A	46	N/A	1.6 m/s @ 128° SC A No	Nil	<b>CVC vent fans consistently audible</b> . Insects, frogs and bird noise consistently audible. Wind in foliage and aircraft noise occasionally audible.
ATN0074	12/9	18:28 (Eve.)	47	48	49	49	51	55	71	5	42 (37+5)	N/A	46	N/A	0.3 m/s @ 238° SC F No	Nil	<b>CVC vent fans consistently audible</b> . Insects and frogs consistently audible.
ATN0074	15/9	3:44 (Night)	48	49	50	50	50	62	71	5	43 (38+5)	39	46	46	0.7 m/s @ 47° SC F No	Nil	<b>CVC vent fans consistently audible</b> . Insects consistently audible.
R12	12/9	16:45 (Day)	46	48	51	53	58	70	63	Nil	IA	N/A	49	N/A	0.5 m/s @ 103° SC A No	Nil	<b>CVC inaudible</b> . Resident noise, bird noise and distant traffic consistently audible. Traffic passbys, pedestrians and dogs barking occasionally audible.
R12	7/9	20:38 (Eve.)	37	39	43	43	53	66	61	Nil	IA	N/A	49	N/A	1.6 m/s @ 28° SC F No	Nil	<b>CVC inaudible</b> . VPPS hum consistently audible. Insects and frogs consistently audible. Car passby, local traffic and wind in foliage occasionally audible. Aircraft noise audible once.
R12	15/9	2:02 (Night)	35	38	39	41	43	57	61	Nil	<38	<38	49	53	2.0 m/s @ 9° SC F No	Nil	<b>CVC forklift briefly audible on one occasion</b> . VPPS hum consistently audible. Insects consistently audible. Wind in foliage and birds occasionally audible.
R13	12/9	17:02 (Day)	31	33	47	50	60	65	55	Nil	IA	N/A	43	N/A	0.3 m/s @ 15° SC A No	Nil	<b>CVC inaudible</b> . Bird noise frequently audible. Distant traffic and resident noise occasionally audible.

					Total r	ioise lev	els, dB			Site	e levels,	dB		e limits, dB	Meteorological conditions <sup>3</sup>	Exceedance, dB	Comments
Location	Date	Start time	L <sub>Amin</sub>	L <sub>A90</sub>	L <sub>Aeq</sub>	L <sub>A10</sub>	L <sub>A1</sub>	L <sub>Amax</sub>	L <sub>Ceq</sub>	Mod. factor	L <sub>Aeq</sub>	L <sub>Amax</sub> 2	L <sub>Aeq</sub>	L <sub>Amax</sub> <sup>2</sup>	Very noise- enhancing?		
R13	7/9	20:56 (Eve.)	34	37	40	41	43	47	56	Nil	IA	N/A	43	N/A	1.6 m/s @ 39° SC F No	Nil	<b>CVC inaudible</b> . VPPS hum consistently audible. Wind in foliage frequently audible. Dog barking briefly audible. Aircraft noise audible once.
R13	15/9	2:21 (Night)	35	37	39	40	42	66	56	Nil	IA	IA	43	49	1.5 m/s @ 317° SC F No	Nil	<b>CVC inaudible</b> . VPPS hum consistently audible. Wind in foliage occasionally audible.

Notes: 1. Modifying factor adjustment in accordance with Fact sheet C of the NPfl (refer to Section Error! Reference source not found.).

2. For assessment purposes the recorded  $L_{Amax}$  has been used as a conservative estimate of the  $L_{A1,1min}$ .

3. Meteorological data including wind speed, wind direction and stability category (SC) were taken as an average over 15 minutes from MC's weather station (Refer to Section 3.3).

4. Due to access issues, noise monitoring for ATN007 was conducted at an intermediate location. Total noise levels shown were measured at the alternative location and site contributions calculated back to R22/EPL Point 23.

5. IA = inaudible, N/A = not applicable.

## 5 Conclusion

EMM has completed a survey of mine noise from CVC within the surrounding community based on attended measurements conducted on 7, 12 and 15 September.

Meteorological data for the survey was sourced from Mannering Colliery's meteorological station to determine if the standard noise limits applied as per the NMP or if a positive adjustment of 5 dB to noise limits was applicable due to 'very noise-enhancing' meteorological conditions in accordance with the NPfI. Meteorological conditions were 'standard' or 'noise-enhancing' during all monitoring and, in accordance with the NMP, the standard noise limits applied for all measurements.

The assessment of noise from site included consideration of modifying factors for annoying noise characteristics, where relevant, and in accordance with the NPfI. A modifying factor for LFN was applicable at R22 (ATN007) during the day, evening and night period measurements. Therefore, in accordance with the NPfI, a 2 dB positive adjustment was applied to the estimated site  $L_{Aeq,15min}$  for the day measurement and a 5 dB positive adjustment was applied to the estimated site  $L_{Aeq,15min}$  for the evening and night period measurements.

 $CVC L_{Aeq,15min}$  and  $L_{Amax}$  noise levels during this survey (Q3 2022) were below relevant noise limits at all monitoring locations as outlined in the DC, EPL and NMP.

CVC L<sub>Aeq,15min</sub> were also compared to the long-term noise goals applicable at R11 (ATN002), R12, R13 and R22 (ATN007). CVC L<sub>Aeq,15min</sub> were less than these during all measurements at R11 (ATN002), R12 and R13. However, at R22 (ATN007), site L<sub>Aeq,15min</sub> exceeded the relevant long-term goal by 1, 2 and 3 dB during the day, evening and night period measurements respectively.

## References

Chain Valley Colliery and Mannering Colliery Noise Management Plan, 2022. NSW Department of Planning and Environment, Development Consent SSD5465, 2020. NSW Environment Protection Authority, Environment Protection License 1770, 2022. NSW Environment Protection Authority, Industrial Noise Policy, 2000. NSW Environment Protection Authority, Industrial Noise Policy application notes, 2017. NSW Environment Protection Authority, Noise Policy for Industry, 2017.

# Appendix A Glossary of acoustic terms



Several technical terms are discussed in this report. These are explained in Table A.1.


Term	Description
dB	Noise is measured in units called decibels (dB). There are several scales for describing noise, the most common being the 'A-weighted' scale. This attempts to closely approximate the frequency response of the human ear.
L <sub>A1</sub>	The 'A-weighted' noise level which is exceeded 1% of the time.
L <sub>A1,1min</sub>	The 'A-weighted' noise level exceeded for 1% of the specified time period of 1 minute.
L <sub>A10</sub>	The 'A-weighted' noise level which is exceeded 10% of the time.
L <sub>A90</sub>	Commonly referred to as the background noise level. The 'A-weighted' noise level exceeded 90% of the time.
L <sub>Aeq</sub>	The energy average noise from a source. This is the equivalent continuous 'A-weighted' sound pressure level over a given period. The $L_{Aeq,15min}$ descriptor refers to an $L_{Aeq}$ noise level measured over a 15-minute period.
L <sub>Amin</sub>	The minimum 'A-weighted' noise level received during a measuring interval.
L <sub>Amax</sub>	The maximum root mean squared 'A-weighted' sound pressure level (or maximum noise level) received during a measuring interval.
L <sub>Ceq</sub>	The equivalent continuous 'C-weighted' sound pressure level over a given period. The L <sub>Ceq,15min</sub> descriptor refers to an L <sub>Ceq</sub> noise level measured over a 15 minute period. C-weighting can be used to measure low frequency noise.
Day period	Monday – Saturday: 7 am to 6 pm, on Sundays and Public Holidays: 8 am to 6 pm.
Evening period	Monday – Saturday: 6 pm to 10 pm, on Sundays and Public Holidays: 6 pm to 10 pm.
Night period	Monday – Saturday: 10 pm to 7 am, on Sundays and Public Holidays: 10 pm to 8 am.
Temperature inversion	A meteorological condition where the atmospheric temperature increases with altitude.

### Table A.1Glossary of acoustic terms

It is useful to have an appreciation of decibels (dB), the unit of noise measurement. Table A.2 gives an indication as to what an average person perceives about changes in noise levels. Examples of common noise levels are provided in Figure A.1.

#### Table A.2Perceived change in noise

Change in sound pressure level (dB)	Perceived change in noise in surrounding environment
up to 2	not perceptible
3	just perceptible
5	noticeable difference
10	twice (or half) as loud
15	large change
20	four times (or quarter) as loud



#### Figure A.1 Common noise levels

# Appendix B Project approval extract



- 4. Prior to 31 March 2014, and every 12 months thereafter for each calendar year in which coal haulage from the site is undertaken utilising public roads, unless the Planning Secretary directs otherwise, the Applicant must commission a suitably qualified person, whose appointment has been approved by the Planning Secretary at least one month prior to undertaking the audit, to conduct an Independent Traffic Audit of the development. This audit must:
  - (a) be undertaken without prior notice to the Applicant, and in consultation with TfNSW, NCC, CC Council and the CCC;
  - (b) assess the impact of the development on the performance and safety of the road network, including a review of:
    - haulage records;
    - accident records on the haulage route, infringements relating to the code of conduct and any incidents involving haulage vehicles;
      - community complaints register; and
  - (c) assess the effectiveness of the Road Transport Protocol; and, if necessary, recommend measures to reduce or mitigate any adverse (or potentially adverse) impacts.
- 5. Within 1 month of receiving the audit report, or as otherwise agreed by the Planning Secretary, the Applicant must submit a copy of the report to the Planning Secretary, with a detailed response to any of the recommendations contained in the audit report, including a timetable for the implementation of any measures proposed to address the recommendations in the audit report.

A summary of the audit report must be included in the Annual Review.

#### Alternative Coal Transport Options

- 6. Prior to 31 December 2014, and every three years thereafter, the Applicant must prepare and submit to the Planning Secretary for approval, a study of the reasonable and feasible options to reduce or eliminate the use of public roads to transport coal from the development, unless otherwise agreed by the Planning Secretary. The assessment must include:
  - (a) an analysis of the capital, construction and operating costs of the alternative transport options; and
  - (b) quantified social and environmental impacts associated with road and rail transport.

#### NOISE

#### **Noise Impact Assessment Criteria**

7. The Applicant must ensure that the noise generated by the development at any residence on privatelyowned land does not exceed the criteria for the location in Table 1 nearest to that residence.

Location	Day	Evening	Night					
Location	LAeq(15 min)	LAeq(15 min)	L Aeq(15 min)	LA1(1 min)				
R8	38	38	38	45				
R11	49	49	49	54				
R12	49	49	49	53				
R13	43	43	43	49				
R15	36	36	36	45				
R19	37	37	37	45				
R22	46	46	46	46				
all other privately-owned land	35	35	35	45				

Table 1: Noise Criteria dB(A)

Notes:

• To interpret the locations referred to in Table 1, see Appendix 6 and the EIS; and

 Noise generated by the development is to be measured in accordance with the relevant requirements, and exemptions (including certain meteorological conditions), of the NSW Industrial Noise Policy. Appendix 8 sets out the meteorological conditions under which these criteria apply, and the requirements for evaluating compliance with these criteria.

However, these criteria do not apply if the Applicant has a written agreement with the relevant landowner to exceed the noise criteria, and the Applicant has advised the Department in writing of the terms of this agreement.

#### **Operating Conditions**

- 8. The Applicant must:
  - (a) implement best management practice, including all reasonable and feasible noise mitigation measures, to minimise the construction, operational and transport noise generated by the development;
  - (b) regularly assess the noise monitoring and meteorological data and relocate, modify, and/or stop operations on site to ensure compliance with the relevant conditions of this consent;
  - (c) minimise the noise impacts of the development during meteorological conditions under which the noise limits in this consent do not apply (see Appendix 8);
  - (d) use its best endeavours to achieve the long-term noise goals in Table 2, where reasonable and feasible, and report on progress towards achieving these goals in each Annual Review;
  - (e) carry out a comprehensive noise audit of the development in conjunction with each independent environmental audit; and
  - (f) prepare an action plan to implement any additional reasonable and feasible onsite noise mitigation measures identified by each audit;

to the satisfaction of the Planning Secretary.

Location	Day	Evening	Night
Location	L <sub>Aeq(15 min)</sub>	L <sub>Aeq(15 min)</sub>	LAeq(15 min)
R11 – R13	41	41	41
R22	40	40	40

Table 2: Long-term Noise Goals dB(A)

Notes:

- To interpret the locations referred to in Table 2, see Appendix 6 and the EIS; and
- Noise generated by the development is to be measured in accordance with the relevant requirements, and exemptions (including certain meteorological conditions), of the NSW Industrial Noise Policy. Appendix 8 sets out the meteorological conditions under which these criteria apply, and the requirements for evaluating compliance with these criteria.

#### **Noise Management Plan**

- 9. The Applicant must prepare a Noise Management Plan for the development to the satisfaction of the Planning Secretary. This plan must:
  - (a) be prepared in consultation with the EPA and submitted to the Planning Secretary for approval within 4 months of the date of this consent, unless otherwise agreed by the Planning Secretary;
  - (b) describe the measures that would be implemented to ensure compliance with the noise criteria and operating conditions in this consent;
  - (c) describe the proposed noise management system in detail including the mitigation measures that would be implemented to minimise noise during construction and operations, including on and off site road noise generated by vehicles associated with the development; and
  - (d) include a monitoring program that:
    - uses attended monitoring to evaluate the compliance of the development against the noise criteria in this consent;
      - evaluates and reports on:
        - the effectiveness of the on-site noise management system; and
        - compliance against the noise operating conditions; and
      - defines what constitutes a noise incident, and includes a protocol for identifying and notifying the Department and relevant stakeholders of any noise incidents.

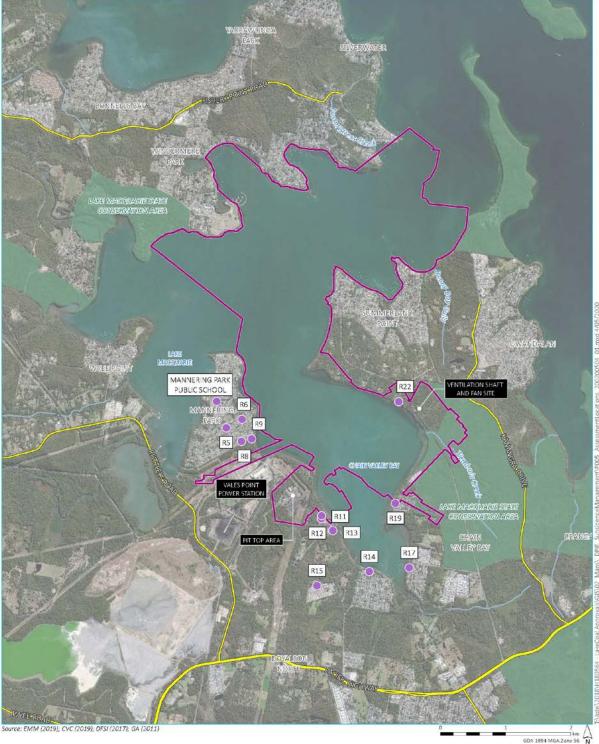
The Applicant must implement the Noise Management Plan as approved by the Planning Secretary.

#### **AIR QUALITY**

#### Odour

10. The Applicant must ensure that no offensive odours are emitted from the site, as defined under the POEO Act.

#### APPENDIX 6 NOISE RECEIVER LOCATIONS



GDA 1994 MGA Zone 56 N Assessment locations

KEY

Assessment location

Chain Valley Colliery development consent boundary

Main road

Watercourse/drainage line

NPWS reserve

Chain Valley Colliery Modification 3



Figure 1: Noise Receiver Locations

#### APPENDIX 8 NOISE COMPLIANCE ASSESSMENT

#### **Applicable Meteorological Conditions**

- 1. The noise criteria in Table 1 of the conditions are to apply under all meteorological conditions except the following:
  - (a) during periods of rain or hail;
  - (b) average wind speed at microphone height exceeds 5 m/s;
  - (c) wind speeds greater than 3 m/s measured at 10 m above ground level; or
  - (d) temperature inversion conditions greater than 3°C/100 m.

#### **Determination of Meteorological Conditions**

2. Except for wind speed at microphone height, the data to be used for determining meteorological conditions must be that recorded by the meteorological station described in condition 14 of schedule 3.

#### **Compliance Monitoring**

- 3. Attended monitoring is to be used to evaluate compliance with the relevant conditions of this consent.
- 4. This monitoring must be carried out at least 4 times in each calendar year (ie at least once every 3 months), unless the Planning Secretary directs otherwise.
- 5. Unless otherwise agreed with the Planning Secretary, this monitoring is to be carried out in accordance with the relevant requirements for reviewing performance set out in the *NSW Industrial Noise Policy* (as amended from time to time), in particular the requirements relating to:
  - (a) monitoring locations for the collection of representative noise data;
  - (b) meteorological conditions during which collection of noise data is not appropriate;
  - (c) equipment used to collect noise data, and conformity with Australian Standards relevant to such equipment; and
  - (d) modifications to noise data collected, including for the exclusion of extraneous noise and/or penalties for modifying factors apart from adjustments for duration.

	<ul> <li>results of this monitoring program will be reviewed by a suitably qualified expert and used to determine the appropriateness of the existing irrigation area to receive this effluent;</li> <li>develop a program to monitor creek line channel stability and the health of riparian vegetation within Swindles Creek. Monitoring will be undertaken in accordance with Section 8.5.2 of the Surface Water Impact Assessment (EIS Appendix E) and incorporated into the Colliery's WMP or Biodiversity Management Plan; and</li> </ul>
	<ul> <li>record monitoring data in accordance with the Colliery's WMP and EPL 1770. Monitoring data will be interpreted as it is received to ensure appropriate operational guidance on monitoring water quality within desired parameters.</li> </ul>
	Results of water quality monitoring will be reported in the Annual Review and made available to the CCC, as well as CC Council and LMCC.
Noise	<ul> <li>Management and monitoring of noise will continue to be undertaken in accordance with the Colliery's NMP, which will be reviewed and updated as required to include the commitments made below. Great Southern Energy Pty Limited will:</li> <li>continue attended compliance monitoring on site which will be used to identify potential hot spots and primary noise sources;</li> <li>continue real-time noise monitoring alerts to site personnel to enable implementation of any required rapid noise management initiatives;</li> <li>manage potential non-compliance through a noise complaint handling and response system, including the identification of responsible sources to enable targeted remedial action;</li> <li>assess if further noise mitigation options for the ventilation fans are reasonable and feasible following the receipt of attenuation proposals; and</li> <li>discuss potential management measures or agreement options with the landowner at 275 Cams Boulevard, following receipt of proposals from acoustics specialists.</li> </ul>
	In addition to the above, Great Southern Energy Pty Limited is committed to the progressive implementation of feasible measures to target long-term noise goals which are designed to reduce noise emissions from the Colliery. Long-term options for investigation include:
	<ul> <li>modification to belt/movement alarms;</li> <li>investigation of surface conveyer and coal preparation equipment, to determine if noise reductions are possible;</li> <li>identifying sound attenuation options for the surface bulldozer and front-end loader;</li> </ul>
	<ul> <li>strategic placement of acoustic barriers;</li> <li>attenuation for the surface screener/shaker;</li> <li>installation of quiet rollers for surface conveyor belts;</li> <li>acoustic treatments around compressors; and</li> </ul>
	the use of a conveyor stacker for product coal stockpiling.
Air Quality and greenhouse gases	Management and monitoring of air quality and greenhouse gases will continue to be undertaken in accordance with the Colliery's AQGHGMP, which will be reviewed and updated as required to include the commitments made below Great Southern Energy Pty Limited will: • investigate the use of a stacker to replace hauling between current conveyor
	<ul> <li>system and stockpiles;</li> <li>undertake GHG monitoring comprising measurement of carbon dioxide and methane at the ventilation shaft and fan sites; and</li> </ul>
	<ul> <li>record and report annual diesel, oil, grease, acetylene and electricity use to fulfil National Greenhouse and Energy Reporting Scheme requirements.</li> </ul>
Traffic and transport	Management and monitoring of traffic and transport will continue to be undertaken in accordance with the Colliery's RTP. In addition, Great Southern Energy Pty Limited will continue to investigate alternative options for transporting export coal to the Port of Newcastle, specifically the preferred rail transport option, requiring the construction of a private haul road to the VPPS coal unloading facility and associated infrastructure upgrades. In addition, Great Southern Energy Pty Limited will investigate options to reduce peak hour traffic would be investigated including potentially limiting the peak hourly volumes of the Colliery truck traffic which would be permitted to travel via this intersection should the Colliery not be using rail transport for export coal by five years from the granting of development consent. Alternatively, a pro-rata financial contribution
	to the cost of installing traffic signals at the southbound intersection of the F3 and Sparks Road interchange could be made commensurate with the percentage of Colliery generated traffic using the intersection.
Subsidence	Management and monitoring of subsidence will continue to be undertaken in accordance with the Colliery's SMP or Extraction Plans, which will be reviewed and

# Appendix C EPL extract





Licence -	1770			
	1	Discharge to waters Discharge quality and volume monitoring	Discharge to waters Discharge quality and volume monitoring	Discharge to waters and monitoring from final settlement pond, gravity fed discharge pipe as identified in plan titled "Delta Coal Chain Valley Colliery, Surface EPA Premises Plan, DRG No: C1S0165_2" 10 August 2021 and saved as EPA Document DOC21/691135.
	27	Discharge to waters Discharge quality and volume monitoring	Discharge to waters Discharge quality and volume monitoring	Discharge to waters via dam spillway from final settlement pond adjacent to EPA Point 1 as identified in plan titled "Delta Coal Chain Valley Colliery, Surface EPA Premises Plan, DRG No: C1S0165_2" 10 August 2021 and saved as EPA Document DOC21/691135.

P1.4 The following points referred to in the table below are identified in this licence for the purposes of weather and/or noise monitoring and/or setting limits for the emission of noise from the premises.

EPA identi- fication no.	Type of monitoring point	Location description
9	Noise monitoring	Noise monitoring site R8 as defined in Development Consent SSD-5465 (MOD 3), located at 109 Griffith Street, MANNERING PARK, 2259
12	Noise monitoring	Noise monitoring site R11 as defined in Development Consent SSD-5465 (MOD 3), located at 35 Lakeshore Avenue, CHAIN VALLEY BAY, 2259
13	Noise monitoring	Noise monitoring site R12 as defined in Development Consent SSD-5465 (MOD 3), located at 20 Lakeshore Avenue, Kingfisher Shores, CHAIN VALLEY BAY, 2259
14	Noise monitoring	Noise monitoring site R13 as defined in Development Consent SSD-5465 (MOD 3), located at 33 Karoola Avenue, Kingfisher Shores, CHAIN VALLEY BAY, 2259
16	Noise monitoring	Noise monitoring site R15 as defined in Development Consent SSD-5465 (MOD 3), located at Short Street, Macquarie Shores, CHAIN VALLEY BAY, 2259
20	Noise monitoring	Noise monitoring site R19 as defined in Development Consent SSD-5465 (MOD 3), located at 2 Sunset Parade, CHAIN VALLEY BAY, 2259

### Noise/Weather



Licence -	1770

, ,,,,,,,,,,,,,,,,,,,,,,,,,,,,,,,,,,,,,		
23	Noise monitoring	Noise monitoring site R22 as defined in Development Consent SSD-5465 (MOD 3), located at 275a Cams Boulevard, CHAIN VALLEY BAY, 2259
26	Meteorological Station	Mannering Colliery Meteorological Station, Ruttleys Road, Doyalson 2259.

## 3 Limit Conditions

## L1 Pollution of waters

L1.1 Except as may be expressly provided in any other condition of this licence, the licensee must comply with section 120 of the Protection of the Environment Operations Act 1997.

## L2 Concentration limits

- L2.1 For each monitoring/discharge point or utilisation area specified in the table\s below (by a point number), the concentration of a pollutant discharged at that point, or applied to that area, must not exceed the concentration limits specified for that pollutant in the table.
- L2.2 Where a pH quality limit is specified in the table, the specified percentage of samples must be within the specified ranges.
- L2.3 To avoid any doubt, this condition does not authorise the pollution of waters by any pollutant other than those specified in the table\s.
- L2.4 Water and/or Land Concentration Limits

### **POINT 1,27**

Pollutant	Units of Measure	50 percentile concentration limit	90 percentile concentration limit	3DGM concentration limit	100 percentile concentration limit
Faecal Coliforms	colony forming units per 100 millilitres				200
рН	рН				6.5-8.5
Total suspended solids	milligrams per litre				50



Licence - 1770

## L3 Volume and mass limits

L3.1 For each discharge point or utilisation area specified below (by a point number), the volume/mass of: a) liquids discharged to water; or;

b) solids or liquids applied to the area;

must not exceed the volume/mass limit specified for that discharge point or area.

Point	Unit of Measure	Volume/Mass Limit
1	kilolitres per day	12161
27	kilolitres per day	12161

L3.2 The volumetric daily discharge limit for the premises is the combined discharge measured at EPA discharge points 1 and 27 and must not exceed 12161 kilolitres per day.

## L4 Waste

L4.1 The licensee must not cause, permit or allow any waste to be received at the premises, except the wastes expressly referred to in the column titled "Waste" and meeting the definition, if any, in the column titled "Description" in the table below.

Any waste received at the premises must only be used for the activities referred to in relation to that waste in the column titled "Activity" in the table below.

Any waste received at the premises is subject to those limits or conditions, if any, referred to in relation to that waste contained in the column titled "Other Limits" in the table below.

This condition does not limit any other conditions in this licence.

Code	Waste	Description	Activity	Other Limits
NA	General or Specific exempted waste	Waste that meets all the conditions of a resource exemption under Clause 92 of the Protection of the Environment Operations (Waste) Regulation 2014.	As specified in each particular resource recovery exemption	NA

## L5 Noise limits

L5.1 Noise generated at the premises that is measured at each noise monitoring point established under this licence must not exceed the noise levels specified in Column 4 of the table below for that point during the corresponding time periods specified in Column 1 when measured using the corresponding measurement parameters listed in Column 2.

### POINT 12

Time period	Measurement	Measurement frequency	Noise level dB(A)	
	parameter			



#### Licence - 1770

Day	Day-LAeq (15 minute)	-	49
Evening	Evening-LAeq (15 minute)	-	49
Night	Night-LAeq (15 minute)	-	49
Night	Night-LA1 (1 minute)	-	54

### POINT 13

Time period	Measurement parameter	Measurement frequency	Noise level dB(A)
Day	Day-LAeq (15 minute)	-	49
Evening	Evening-LAeq (15 minute)	-	49
Night	Night-LAeq (15 minute)	-	49
Night	Night-LA1 (1 minute)	-	53

#### POINT 14

Time period	Measurement parameter	Measurement frequency	Noise level dB(A)
Day	Day-LAeq (15 minute)	-	43
Evening	Evening-LAeq (15 minute)	-	43
Night	Night-LAeq (15 minute)	-	43
Night	Night-LA1 (1 minute)	-	49

#### POINT 16

Time period	Measurement parameter	Measurement frequency	Noise level dB(A)
Day	Day-LAeq (15 minute)	-	36
Evening	Evening-LAeq (15 minute)	-	36
Night	Night-LAeq (15 minute)	-	36
Night	Night-LA1 (1 minute)	-	45

## POINT 20

Time period	Measurement parameter	Measurement frequency	Noise level dB(A)
Day	Day-LAeq (15 minute)	-	37
Evening	Evening-LAeq (15 minute)	-	37
Night	Night-LAeq (15 minute)	-	37

Night-LA1 (1 minute)



#### Licence - 1770

Night

45

### POINT 23

Time period	Measurement parameter	Measurement frequency	Noise level dB(A)
Day	Day-LAeq (15 minute)	-	46
Evening	Evening-LAeq (15 minute)	-	46
Night	Night-LAeq (15 minute)	-	46
Night	Night-LA1 (1 minute)	-	46

\_

#### POINT 9

Time period	Measurement parameter	Measurement frequency	Noise level dB(A)
Day	Day-LAeq (15 minute)	-	38
Evening	Evening-LAeq (15 minute)	-	38
Night	Night-LAeq (15 minute)	-	38
Night	Night-LA1 (1 minute)	-	45

L5.2 The licensee must ensure that noise generated on the premises does not exceed:

a) 35 LAeq(15min) during the day, evening or night at any privately owned land nearest to the residence apart from those receivers identified in Condition 5.1; and

b) 45 LA1(1min) during the night at any privately owned land nearest to the residence apart from those receivers identified in Condition 5.1.

- Note: The licensee may provide to the EPA written evidence of any agreement with a landholder which is subject to the above noise limits. The written evidence may be submitted with a licence variation to remove the landholder from the above tables.
- L5.3 For the purpose of condition L5.1 and condition L5.2:
  (a) Day is defined as the period from 7am to 6pm Monday to Saturday and 8am to 6pm Sunday and public holidays;
  (b) Evening is defined as the period 6pm to 10pm, and

(c) Night is defined as the period from 10pm to 7am Monday to Saturday and 10pm to 8am Sunday and public holidays.

L5.4 The noise limits set out in condition L5.1 and condition L5.2 apply under all meterorological conditions except for any one of the following:



Licence - 1770

- (a) Wind speeds greater than 3 metres/second at 10 metres above ground level; or
- (b) Stability category F temperature inversion conditions and wind speeds greater than 2 metres/second at
- 10 metres above ground level; or
- (c) Stability category G temperature inversion conditions.
- (d) Or as defined under the NSW EPA Noise Policy for Industry 2017.
- L5.5 For the purpose of condition L5.4:

(a) the meteorological data to be used for determining meteorological conditions is the data recorded at the meteorological station identified in this licence as EPA Identification Point 26.
 (b) Stability estagent temperature inversion conditions are to be determined in concretence with the NSW.

(b) Stability category temperature inversion conditions are to be determined in accordance with the NSW EPA Noise Policy for Industry 2017.

- Note: The weather station must be designed, commissioned and operated in a manner to obtain the necessary parameters required under the above condition.
- L5.6 For the purpose of determining the noise generated at the premises the licensee must use a Class 1 or Class 2 noise monitoring device as defined by AS IEC61672.1 and AS IEC61672.2-2004, or other noise monitoring equipment accepted by the EPA in writing.
- L5.7 To determine compliance:

1. With the  $L_{Aeq(15 min)}$  noise limits in condition L5.1 and condition L5.2, the licensee must locate noise monitoring equipment;

(a) within 30 metres of a dwelling facade (but not closer than 3 metres) where any dwelling on the property is situated more then 30 metres from the property boundary that is closest to the premises;

(b) approximately on the boundary where any dwelling is situated 30 metres or less from the property boundary that is closest to the premises, or, where applicable,

(c) within approximately 50 metres if the boundary of a national park or nature reserve.

2. With the LA1(1 minute) noise limits in condition L5.1 and L5.2, the noise monitoring equipment must be located within 1 metre of a dwelling facade.

3. With the noise limits in condition L5.1 and condition L5.2, the noise monitoring equipment must be located;

(a) at the most affected point at a location where there is no dwelling at the location, or

(b) at the most affected point within an area at a location prescribed by conditions L5.7 1(a) or L5.7 1(b).

- L5.8 A non-compliance of condition L5.1 or condition L5.2 will still occur where noise generated from the premises in excess of the appropriate limit is measured;a) at a location other than an area prescribed by conditions L5.7 1(a) and L5.7 1(b), and /orb) at a point other than the most affected point at a location.
- L5.9 For the purposes of determining the noise generated at the premises all applicable modification factors as described in the NSW EPA Noise Policy for Industry 2017 must be applied, as appropriate, to the noise levels measured by the noise monitoring equipment.



Licence - 1770

M3.2 Subject to any express provision to the contrary in this licence, monitoring for the concentration of a pollutant discharged to waters or applied to a utilisation area must be done in accordance with the Approved Methods Publication unless another method has been approved by the EPA in writing before any tests are conducted.

## M4 Environmental monitoring

### Requirement to monitor noise

M4.1 To determine compliance with condition L5.1, attended noise monitoring must be undertaken in accordance with conditions L5.7 and L5.8, and

(a) at each one of the locations listed in condition L5.1;

(b) occur quarterly within the reporting period of the Environment Protection Licence with at least 2 months between monitoring periods;

(c) occur during each day, evening and night period as defined in the NSW Industrial Noise Policy (EPA 2000) for a minimum of 15 minutes for three of the quarters;

(d) the night time 15 minute attended monitoring in accordance with c) must be undertaken between the hours of 1am and 4am;

(e) the night time LA1 (1 min) attended monitoring in accordance with c) must be undertaken between the hours of 1am and 4am;

(f) one quarterly monitoring must occur during each day, evening and night period as defined in the NSW EPA Noise Policy for Industry 2017 for a minimum of 1.5 hours during the day; 30 minutes during the evening; and 1 hours during the night, and

(g) each quarterly monitoring must be undertaken on a different day(s) of the week not including Saturdays, Sundays and public holidays; and

(h) these monitoring conditions take effect in the 2015 Reporting period.

Note: The intention of this condition is that quarterly monitoring be undertaken at each sensitive receiver. That at each sensitive receiver monitoring is undertaken over a range of different days excluding weekends and public holidays during the reporting period so as to be representative of operating hours. That night time 15 minute attended monitoring and the LA1 (1min) monitoring for three of the quarters be undertaken at worst case being the most stable atmospheric conditions and when noise would be most intrusive to sleep. All of the sensitive receivers do not have to be monitored on the same day, evening and night for sub condition f.

M4.2 For the Annual Reporting Period ending March 2015 the EPA will accept all monitoring required by the current Department of Planning and Environment consent (usually quarterly monitoring for noise as dB(A) Leq15minutes) for compliance with noise monitoring requirements in this licence, as a single report attached to the Annual Return for the premises.

## M5 Weather monitoring

M5.1 At the point(s) identified below, the licensee must monitor (by sampling and obtaining results by analysis) the parameters specified in Column 1 of the table below, using the corresponding sampling method, units of measure, averaging period and sampling frequency, specified opposite in the Columns 2, 3, 4 and 5 respectively.

# Appendix D Calibration certificates



	10 13880TV	and and a second				
	MAN	NIT IV	I D NU	TEN MA	SUL IV	
		ENES .				1948
		-				
		CFF				
			ALIBRATION			
		C	ALIBRATION	N		
			TIFICATE NO: C305			
EQUIP	PMENT TEST	TED: S	ound Level Calibra	tor		
	facturer:					
1	Type No:		Serial No:	79952		
	Owner:		Scott Street			
		Newcas	tle, NSW 2300			
	rformed:	Measure	d Output Pressure le	vel, Frequency &	Distortion	
Co	mments:	See Deta	ails overleaf. All Test	Passed.		
Paramete	er Pre- Adj	Adj Y/N	Output:	Frequency	THD&N	
Level1		N	(dB re 20 µPa) 94.12 dB	(Hz) 999.99 Hz	(%) 1.58 %	
Level2		N	114.05 dB	999.99 Hz	1.12 %	
	Incertainty		±0.11 dB	±0.05%	±0.20 %	
	(at 95% c.l.) N OF TEST:	) k=2				
	Pressure	1007 hl			16/09/2021	
	nperature Humidity		C ±1° C Date of 5 ±5%		16/09/2021 16/09/2021	
Relative	runnunty	43 70	5 10 70	Date of issue :	10/09/2021	
Acu-	Vib Test					
Pr	ocedure:	Test Met	hod: AS IEC 60942 -	- 2017	/	
		0 /1		~ /		
Снеске	DBY:	K)	AUTHORISED	. A	L	
Снеске	ED BY:	KQ	AUTHORISED SIGNATURE:		544	
	Accr		SIGNATURE:			
Results of	Accr the tests, calibra erence equipment	ation and/or int that has b	SIGNATURE: ompliance with ISO/IEC 1702 measurements included in th even calibrated by the Austra	25 - Calibration his document are traceal lian National Measurem	ble to SI units	
Results of through refe	Accr the tests, calibra erence equipmen other	ation and/or in that has b NATA accre	SIGNATURE: 000000000000000000000000000000000000	25 - Calibration his document are traceal lian National Measurem ating traceability.	ble to SI units ent Institute or	
Results of through refe This The uncertai	Accr the tests, calibra erence equipmen other report applies or inties quoted are	ation and/or Int that has b NATA accre Inly to the iter calculated i	SIGNATURE: """ ompliance with ISO/IEC 1700 measurements included in th been calibrated by the Austra edited laboratories demonstra m identified in the report and in accordance with the method	25 - Calibration his document are traceal lian National Measurem ating traceability. may not be reproduced bods of the ISO Guide to	ole to SI units ent Institute or in part. the Uncertainty	
Results of through refe This The uncertai	Accr the tests, calibra erence equipmen other report applies or inties quoted are	ation and/or Int that has b NATA accre Inly to the iter calculated i	SIGNATURE: ompliance with ISO/IEC 1702 measurements included in th even calibrated by the Austra edited laboratories demonstra m identified in the report and	25 - Calibration his document are traceal lian National Measurem ating traceability. may not be reproduced bods of the ISO Guide to	ole to SI units ent Institute or in part. the Uncertainty	
Results of through refe This The uncertai	Accr the tests, calibra erence equipmen other report applies or inties quoted are	ation and/or Int that has b NATA accre Inly to the iter calculated i	SIGNATURE: """ ompliance with ISO/IEC 1700 measurements included in th been calibrated by the Austra edited laboratories demonstra m identified in the report and in accordance with the method	25 - Calibration his document are traceal lian National Measurem ating traceability. may not be reproduced bods of the ISO Guide to	ole to SI units ent Institute or in part. the Uncertainty	
Results of through refe This The uncertai	Accr the tests, calibra erence equipmen other report applies or inties quoted are	ation and/or Int that has b NATA accre Inly to the iter a calculated i led at a cove	SIGNATURE: ompliance with ISO/IEC 1702 measurements included in th veen calibrated by the Austra addited laboratories demonstra m identified in the report and in accordance with the method erage factor of 2 with a confid	25 - Calibration nis document are traceal lian National Measurem ating traceability. may not be reproduced ods of the ISO Guide to lence interval of approxi	ble to SI units ent Institute or in part. the Uncertainty mately 95%.	
Results of through refe This The uncertai	Accr the tests, calibra erence equipmen other report applies or inties quoted are	ation and/or Int that has b NATA accre Inly to the iter a calculated i led at a cove	SIGNATURE: ompliance with ISO/IEC 1702 measurements included in th veen calibrated by the Austra addited laboratories demonstra m identified in the report and in accordance with the method erage factor of 2 with a confid	25 - Calibration nis document are traceal lian National Measurem ating traceability. may not be reproduced ods of the ISO Guide to lence interval of approxi	ble to SI units ent Institute or in part. the Uncertainty mately 95%.	
Results of through refe This The uncertai of Measur	Accr the tests, calibra erence equipmen other report applies or inties quoted are rement and quot	ation and/or in that has b NATA accree haly to the iten e calculated i led at a cove	SIGNATURE: ompliance with ISO/IEC 1702 measurements included in the seen calibrated by the Austra edited laboratories demonstra m identified in the report and in accordance with the method erage factor of 2 with a confid	25 - Calibration his document are traceal lian National Measurem ating traceability. may not be reproduced ods of the ISO Guide to lence interval of approxi	ole to SI units ent Institute or in part. the Uncertainty mately 95%.	
Results of through refe This The uncertai of Measur	Accr the tests, calibra erence equipmen other report applies on inties quoted are rement and quot Accreditation	ation and/or in that has b NATA accree only to the iten the calculated in the d at a cover CALI	SIGNATURE: ompliance with ISO/IEC 1702 measurements included in the included in the Austra addied laboratories demonstra m identified in the report and in accordance with the methor arage factor of 2 with a confident CU-VIDELE IBRATIONS SALES	25 - Calibration his document are traceal lian National Measurem ating traceability. may not be reproduced ods of the ISO Guide to lence interval of approxi ectronic RENTALS REPAI	ole to SI units ent Institute or in part. the Uncertainty mately 95%.	
Results of through refe This The uncertai of Measur	Accr the tests, calibra erence equipmen other report applies or inties quoted are rement and quot Accretation inties quoted are rement and quot Accretation Accret	Ation and/or in that has b NATA accree hay to the iter e calculated i led at a cover ACALI	SIGNATURE: ompliance with ISO/IEC 1702 measurements included in the readilted laboratories demonstra m identified in the report and in accordance with the methor erage factor of 2 with a confid CU-VIDELE IBRATIONS SALES ad Office & Calibration Laboo E 14, 22 Hudson Ave. Castle HUNS	25 - Calibration his document are traceal lian National Measurem ating traceability. may not be reproduced ods of the ISO Guide to lence interval of approxi ectronic RENTALS REPAI ratory	ole to SI units ent Institute or in part. the Uncertainty mately 95%.	
Results of through refe This The uncertai of Measur	Accr the tests, calibra erence equipmen other report applies or inities quoted are rement and quot Accretion Accreti	Ation and/or in that has b NATA accree hay to the iter e calculated i led at a cover ACALI	SIGNATURE: ompliance with ISO/IEC 1702 measurements included in the seen calibrated by the Austra adited laboratories demonstra m identified in the report and in accordance with the method arage factor of 2 with a confid U - VID ELE IBRATIONS SALES ad Office & Calibration Labo	25 - Calibration his document are traceal lian National Measurem ating traceability. may not be reproduced ods of the ISO Guide to lence interval of approxi ectronic RENTALS REPAI ratory	ole to SI units ent Institute or in part. the Uncertainty mately 95%.	
Results of through refe This The uncertai of Measur	Accr the tests, calibra erence equipmen other report applies or inties quoted are rement and quot Accretation inties quoted are rement and quot Accretation Accret	Ation and/or in that has b NATA accree only to the item e calculated in calculated in calculated in calculated in calculated in calculated in calculated in calculated in calculated in the calculated in calculated	SIGNATURE: ompliance with ISO/IEC 1702 measurements included in the sedited laboratories demonstration in identified in the report and in accordance with the method arage factor of 2 with a confident <b>CU-VibEle</b> IBRATIONS SALES ad Office & Calibration Laboo rt 14, 22 Hudson Ave. Castle Hill NSY (02) 9680 8133 WWW, acu-vib.com.au	25 - Calibration his document are traceal lian National Measurem ating traceability. may not be reproduced ods of the ISO Guide to lence interval of approxi ectronic RENTALS REPAI ratory w 2154	ole to SI units ent Institute or in part. the Uncertainty mately 95%.	
Results of through refe This The uncertai of Measur	Accr the tests, calibra erence equipmen other report applies or inties quoted are rement and quot Accretation inties quoted are rement and quot Accretation Accret	Ation and/or in that has b NATA accree hay to the iter e calculated i led at a cover ACALI	SIGNATURE: ompliance with ISO/IEC 1702 measurements included in the sedical laboratories demonstra- adited laboratories demonstra- m identified in the report and in accordance with the method arage factor of 2 with a confidence <b>UDENTIFY of the Second Second</b> <b>UDENTIFY of the Second</b> <b>UDENTIFY</b>	25 - Calibration nis document are traceal lian National Measurem ating traceability. may not be reproduced ods of the ISO Guide to lence interval of approxi ectronic RENTALS REPAI ratory w 2154	ole to SI units ent Institute or in part. the Uncertainty mately 95%.	
Results of through refe This The uncertai of Measur	Accr the tests, calibra erence equipmen other report applies or inties quoted are rement and quot Accretation inties quoted are rement and quot Accretation Accret	Ation and/or in that has b NATA accree hay to the iter e calculated i led at a cover ACALI	SIGNATURE: ompliance with ISO/IEC 1702 measurements included in the reen calibrated by the Austra addited laboratories demonstra m identified in the report and in accordance with the methor arage factor of 2 with a confid <b>CU-VIDEE</b> IBRATIONS SALES ad Office & Calibration Laboo r 14, 22 Hudson Ave. Castle Hill NS' (02) 9680 8133 WWW.acu-vib.com.au Bge 1 of 2 Calibration Certificato	25 - Calibration nis document are traceal lian National Measurem ating traceability. may not be reproduced ods of the ISO Guide to lence interval of approxi ectronic RENTALS REPAI ratory w 2154	ole to SI units ent Institute or in part. the Uncertainty mately 95%.	
Results of through refe This The uncertai of Measur	Accr the tests, calibra erence equipmen other report applies or inties quoted are rement and quot Accretation inties quoted are rement and quot Accretation Accret	Ation and/or in that has b NATA accree hay to the iter e calculated i led at a cover ACALI	SIGNATURE: ompliance with ISO/IEC 1702 measurements included in the reen calibrated by the Austra addited laboratories demonstra m identified in the report and in accordance with the methor arage factor of 2 with a confid <b>CU-VIDEE</b> IBRATIONS SALES ad Office & Calibration Laboo r 14, 22 Hudson Ave. Castle Hill NS' (02) 9680 8133 WWW.acu-vib.com.au Bge 1 of 2 Calibration Certificato	25 - Calibration nis document are traceal lian National Measurem ating traceability. may not be reproduced ods of the ISO Guide to lence interval of approxi ectronic RENTALS REPAI ratory w 2154	ole to SI units ent Institute or in part. the Uncertainty mately 95%.	
Results of through refe This The uncertai of Measur	Accr the tests, calibra erence equipmen other report applies or inties quoted are rement and quot Accretation inties quoted are rement and quot Accretation Accret	Ation and/or in that has b NATA accree hay to the iter e calculated i led at a cover ACALI	SIGNATURE: ompliance with ISO/IEC 1702 measurements included in the reen calibrated by the Austra addited laboratories demonstra m identified in the report and in accordance with the methor arage factor of 2 with a confid <b>CU-VIDEE</b> IBRATIONS SALES ad Office & Calibration Laboo r 14, 22 Hudson Ave. Castle Hill NS' (02) 9680 8133 WWW.acu-vib.com.au Bge 1 of 2 Calibration Certificato	25 - Calibration nis document are traceal lian National Measurem ating traceability. may not be reproduced ods of the ISO Guide to lence interval of approxi ectronic RENTALS REPAI ratory w 2154	ole to SI units ent Institute or in part. the Uncertainty mately 95%.	
Results of through refe This The uncertai of Measur	Accr the tests, calibra erence equipmen other report applies or inties quoted are rement and quot Accretation inties quoted are rement and quot Accretation Accret	Ation and/or in that has b NATA accree hay to the iter e calculated i led at a cover ACALI	SIGNATURE: ompliance with ISO/IEC 1702 measurements included in the reen calibrated by the Austra addited laboratories demonstra m identified in the report and in accordance with the methor arage factor of 2 with a confid <b>CU-VIDEE</b> IBRATIONS SALES ad Office & Calibration Laboo r 14, 22 Hudson Ave. Castle Hill NS' (02) 9680 8133 WWW.acu-vib.com.au Bge 1 of 2 Calibration Certificato	25 - Calibration nis document are traceal lian National Measurem ating traceability. may not be reproduced ods of the ISO Guide to lence interval of approxi ectronic RENTALS REPAI ratory w 2154	ole to SI units ent Institute or in part. the Uncertainty mately 95%.	
Results of through refe This The uncertai of Measur	Accr the tests, calibra erence equipmen other report applies or inties quoted are rement and quot Accretation inties quoted are rement and quot Accretation Accret	Ation and/or in that has b NATA accree hay to the iter e calculated i led at a cover ACALI	SIGNATURE: ompliance with ISO/IEC 1702 measurements included in the reen calibrated by the Austra addited laboratories demonstra m identified in the report and in accordance with the methor arage factor of 2 with a confid <b>CU-VIDEE</b> IBRATIONS SALES ad Office & Calibration Laboo r 14, 22 Hudson Ave. Castle Hill NS' (02) 9680 8133 WWW.acu-vib.com.au Bge 1 of 2 Calibration Certificato	25 - Calibration nis document are traceal lian National Measurem ating traceability. may not be reproduced ods of the ISO Guide to lence interval of approxi ectronic RENTALS REPAI ratory w 2154	ole to SI units ent Institute or in part. the Uncertainty mately 95%.	







## CERTIFICATE OF CALIBRATION

## CALIBRATION OF

Sound Level Meter: Microphone: PreAmplifier: Supplied Calibrator: Brüel & Kjær Type 2250 Brüel & Kjær Type 4189 Brüel & Kjær Type ZC-0032 None BZ7222 Version 4.7.6

Software version: Instruction manual: BZ7222 Version 4.7.6 BE1712-22

## CUSTOMER

EMM Consulting Ground Floor, Suite 1 20 Chandos Street 2065 St Leonards New South Wales, Australia

## CALIBRATION CONDITIONS

Preconditioning:4 hours at  $23^{\circ}C \pm 3^{\circ}C$ Environment conditions:See actual values in sections.

## SPECIFICATIONS

The Sound Level Meter Brüel & Kjær Type 2250 has been calibrated in accordance with the requirements as specified in IEC 61672-1:2013 class 1. Procedures from IEC 61672-3:2013 were used to perform the periodic tests. The accreditation assures the traceability to the international units system SI.

## PROCEDURE

The measurements have been performed with the assistance of Brüel & Kjær Sound Level Meter Calibration System 3630 with application software type 7763 (version 8.2 - DB: 8.20) by using procedure B&K proc 2250, 4189 (IEC 61672:2013).

## RESULTS

Calibration Mode: Calibration as received.

The reported expanded uncertainty is based on the standard uncertainty multiplied by a coverage factor k = 2 providing a level of confidence of approximately 95 %. The uncertainty evaluation has been carried out in accordance with EA-4/02 from elements originating from the standards, calibration method, effect of environmental conditions and any short time contribution from the device under calibration.

Date of calibration: 2020-11-26

rsen Lene Petersen

Calibration Technician

No: CDK2007931

Page 1 of 12

No: 3029363 Id: -No: 3260501 No: 30109

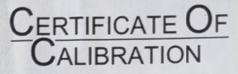
Pattern Approval:

Type 2250 has been cali

Date of issue: 2020-11-26

Erik Bruus

Approved Signatory



**CERTIFICATE NO: SLM31670** 

EQUIPMENT TESTED: Sound Level Meter

Manufacturer: B&K Type No: 2250 Mic. Type: 4189 Pre-Amp. Type: ZC0032

Serial No: 2759405 Serial No: 2983733 Serial No: 22666

Filter Type: 1/3 Octave

Owner: EMM Consulting Level 3, 175 Scott Street Newcastle, NSW 2300

Tests Performed: IEC 61672-3:2013 & IEC 61260-3:2016

Comments: All Test passed for Class 1. (See overleaf for details) **CONDITIONS OF TEST:** 

**Ambient Pressure** Temperature **Relative Humidity** 

992 hPa ±1 hPa 26 °C ±1° C 48 % ±5%

Date of Receipt : 02/02/2022 Date of Calibration: 02/02/2022 Date of Issue : 03/02/2022

Test No: F031671

Acu-Vib Test Procedure: AVP10 (SLM) & AVP06 (Filters) **CHECKED BY:** 

**AUTHORISED SIGNATURE:** 

Jack Kielt

Accredited for compliance with ISO/IEC 17025 - Calibration

Results of the tests, calibration and/or measurements included in this document are traceable to SI units through reference equipment that has been calibrated by the Australian National Measurement Institute or other NATA accredited laboratories demonstrating traceability.

This report applies only to the item identified in the report and may not be reproduced in part. The uncertainties quoted are calculated in accordance with the methods of the ISO Guide to the Uncertainty of Measurement and quoted at a coverage factor of 2 with a confidence interval of approximately 95%.



REDITATION Accredited Lab No. 9262 Acoustic and Vibration

Measurements

Acu-Vib Electronics CALIBRATIONS SALES RENTALS REPAIRS

Head Office & Calibration Laboratory Unit 14, 22 Hudson Ave. Castle Hill NSW 2154 (02) 9680 8133 www.acu-vib.com.au

Page 1 of 2 Calibration Certificate AVCERT10.14 Rev.2.0 14/04/2021

### Australia

#### SYDNEY

Ground floor 20 Chandos Street St Leonards NSW 2065 T 02 9493 9500

#### NEWCASTLE

Level 3 175 Scott Street Newcastle NSW 2300 T 02 4907 4800

## BRISBANE

Level 1 87 Wickham Terrace Spring Hill QLD 4000 T 07 3648 1200

#### CANBERRA

Suite 2.04 Level 2 15 London Circuit Canberra City ACT 2601

#### ADELAIDE

Level 4 74 Pirie Street Adelaide SA 5000 T 08 8232 2253

#### MELBOURNE

Suite 8.03 Level 8 454 Collins Street Melbourne VIC 3000 T 03 9993 1900

#### PERTH

Suite 9.02 Level 9 109 St Georges Terrace Perth WA 6000 T 08 6430 4800

#### Canada

TORONTO 2345 Younge S

2345 Younge Street Suite 300 Toronto ON M4P 2E5 T 647 467 1605

#### VANCOUVER

60 W 6th Ave Suite 200 Vancouver BC V5Y 1K1 T 604 999 8297



linkedin.com/company/emm-consulting-pty-limited



emmconsulting.com.au